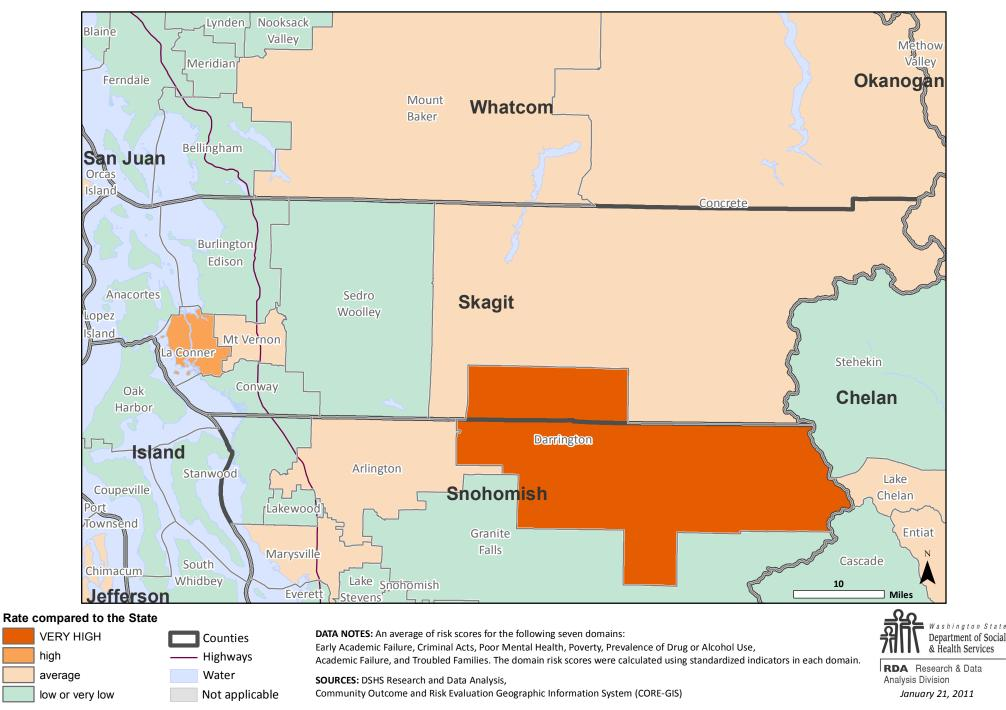
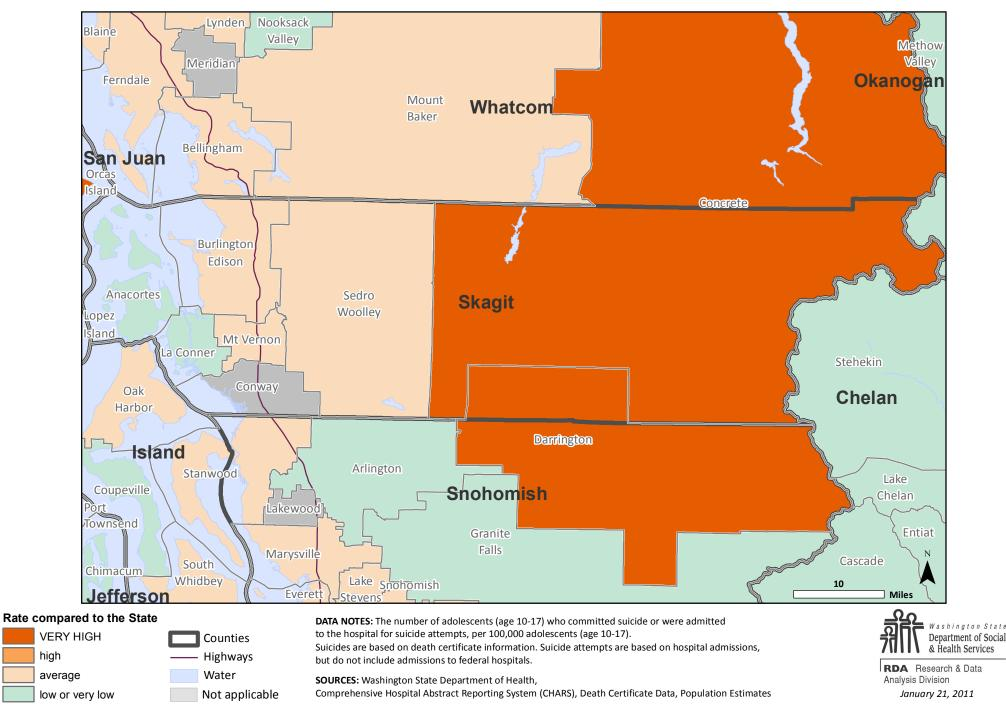
Composite Risk Score

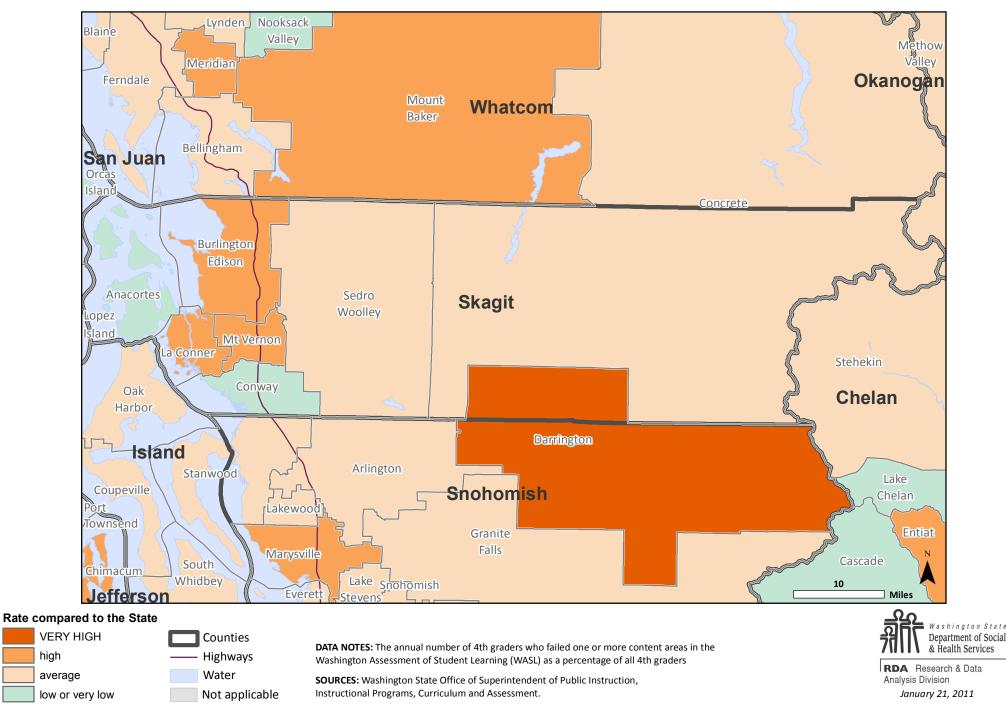


Suicide and Suicide Attempts (Age 10-17)



Poor Academic Performance, Grade 4

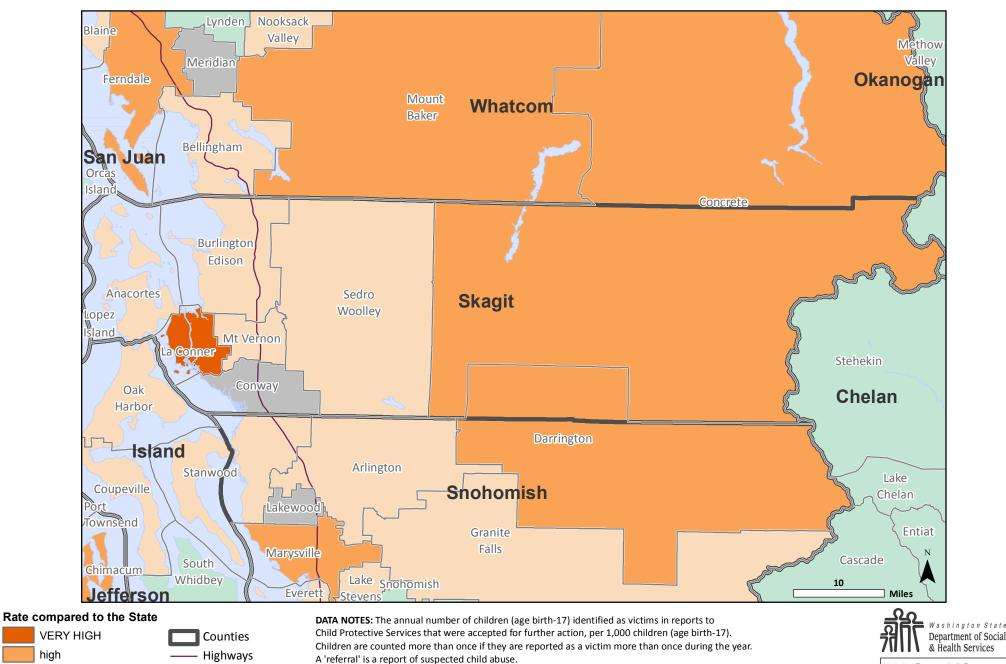
by School District, Skagit County, 2009



high

Victims of Child Abuse and Neglect in Accepted Referrals

by School District, Skagit County, 2009



RDA Research & Data Analysis Division January 21, 2011

SOURCES: DSHS Children's Administration, Administrative Services, FamLink Data Warehouse. Population Estimates: Washington State Department of Health

high

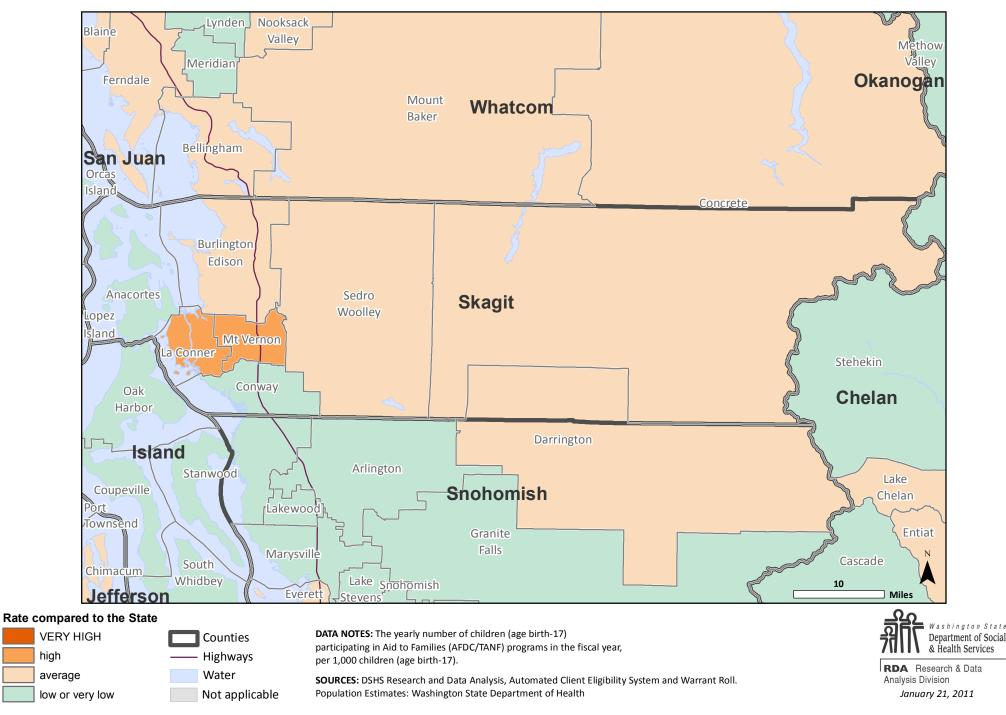
average

low or very low

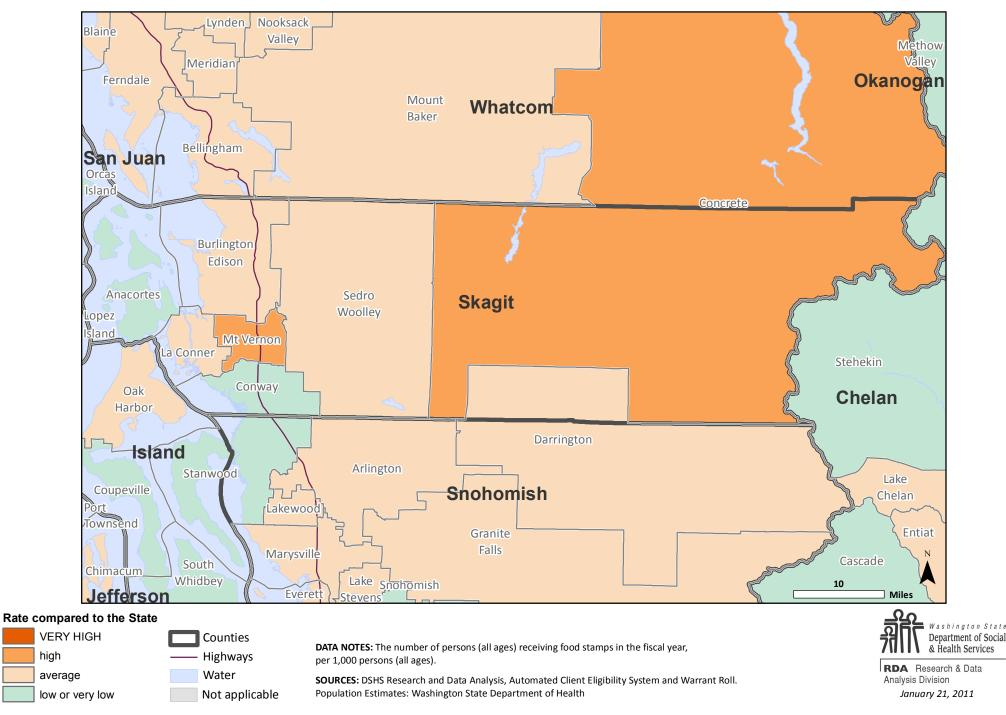
Water

Not applicable

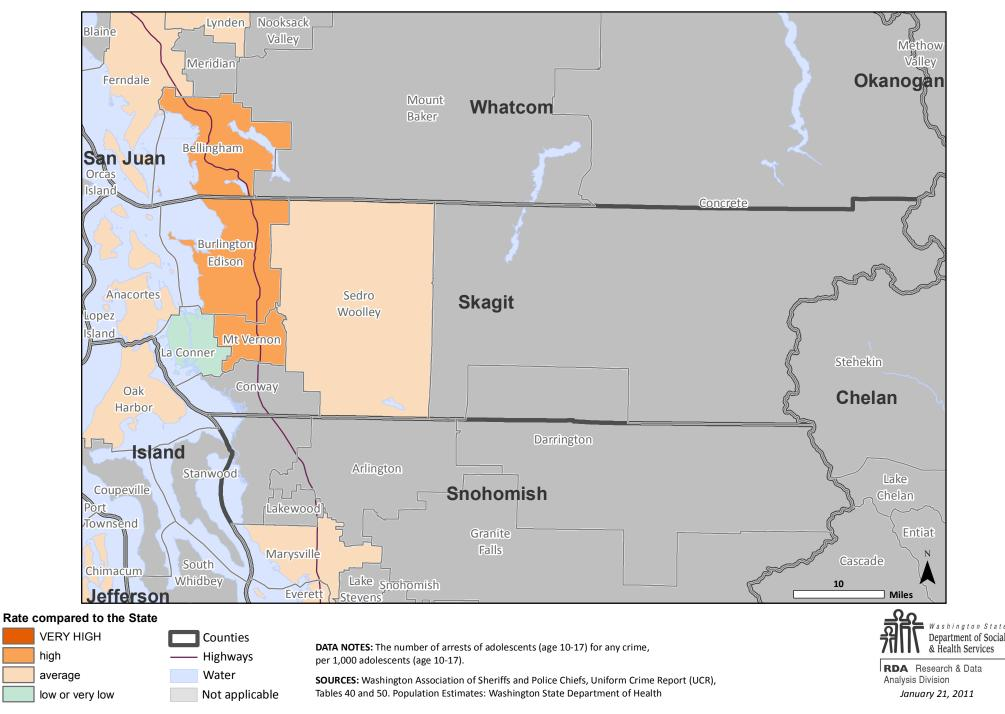
Temporary Assistance to Needy Families (TANF), Child Recipients



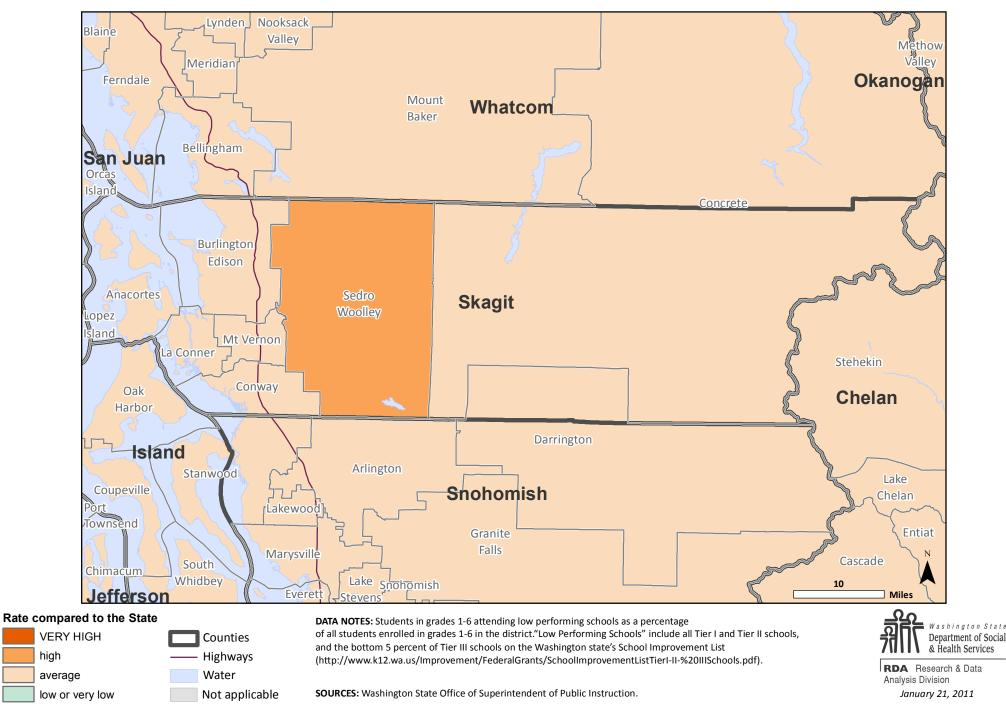
Food Stamp Recipients (All Ages)



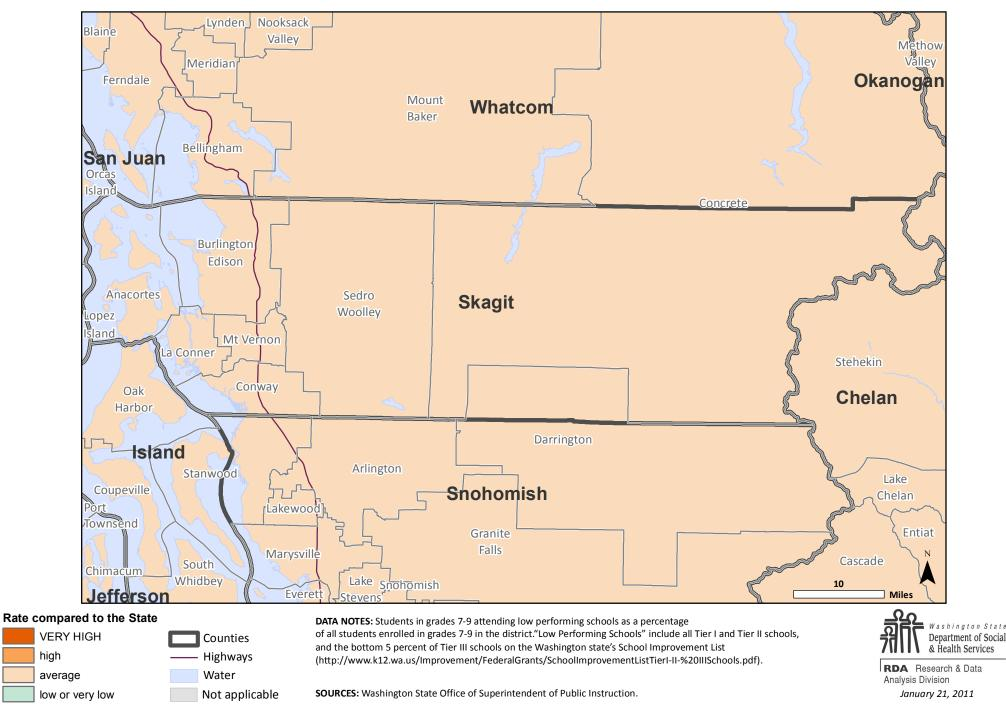
Total Arrests (Age 10-17)



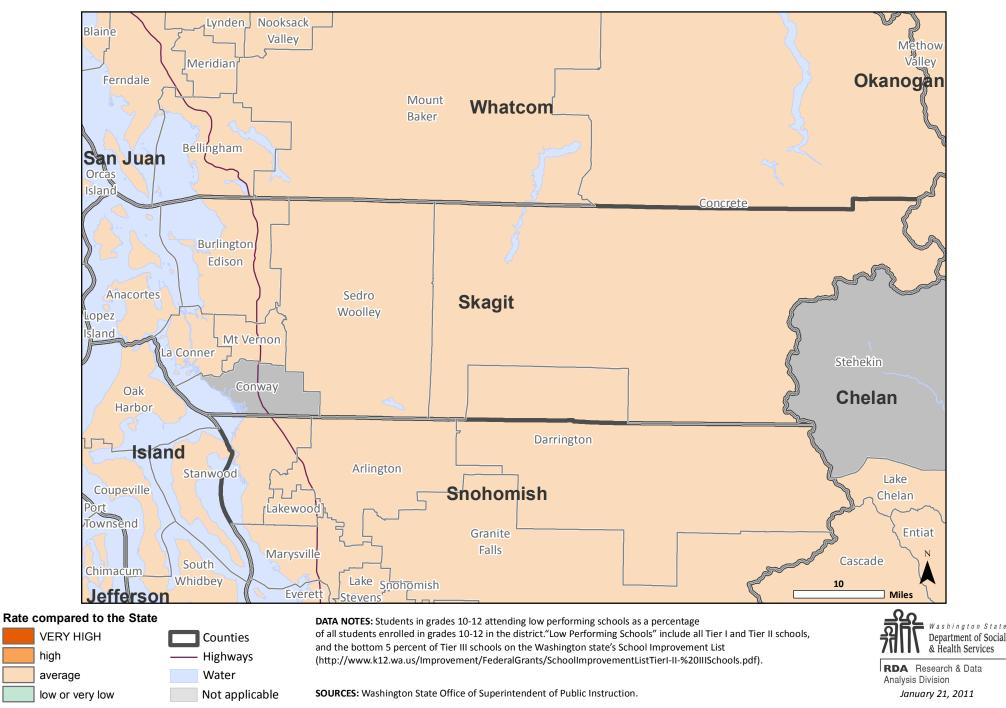
Students in Low Performing Schools, Grades 1-6



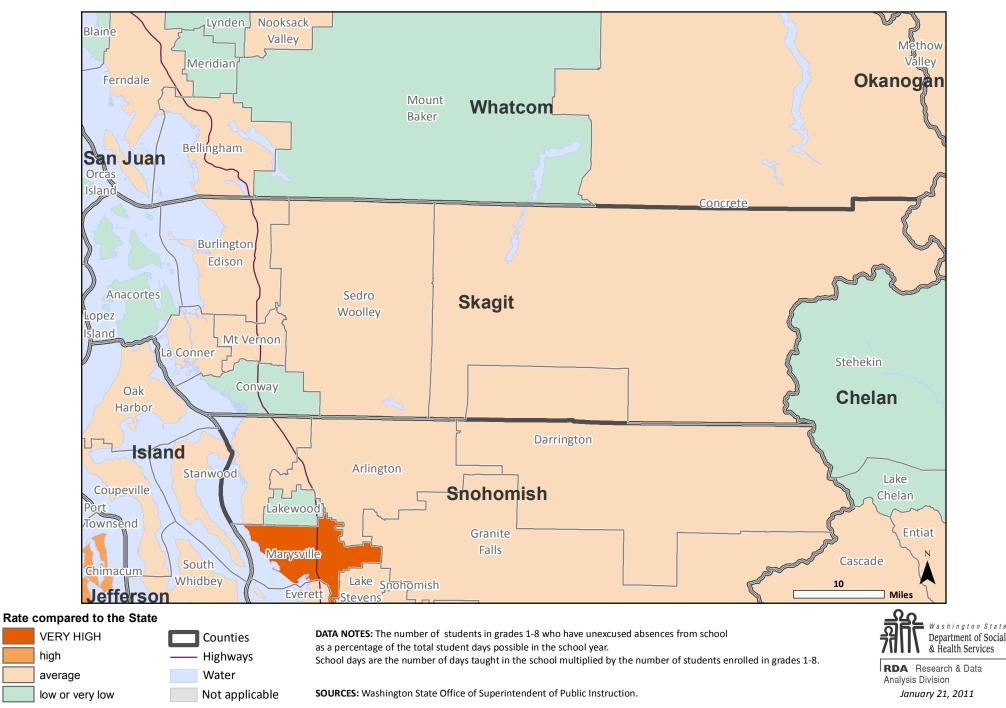
Students in Low Performing Schools, Grades 7-9



Students in Low Performing Schools, Grades 10-12

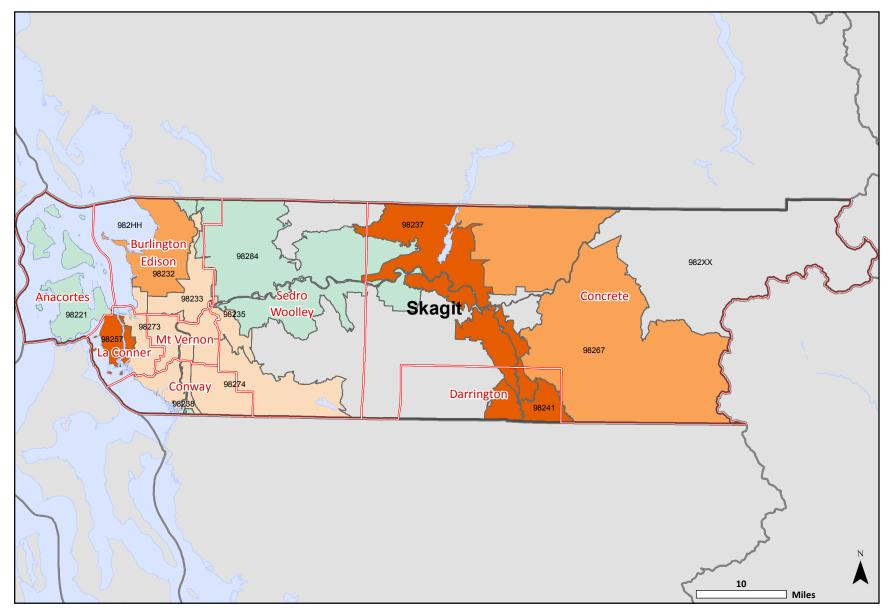


Absenteeism, Grades 1-8



Composite Risk Score

by Zip Code Tabulation Area (ZCTA), Skagit County, 2009



Rate compared to the State



DATA NOTES: Composite Risk Score is an average of risk scores for the following three domains: Poor Mental Health, Economic Deprivation, and Troubled Families. The domain risk scores were calculated using standardized indicators in each domain. Composite Risk Score for each ZCTA is mapped based on the standard deviations from the mean score. ZCTAs are generalized area representations of ZIP Code service routes developed by the Census Bureau for tabulating summary data from Census 2000.

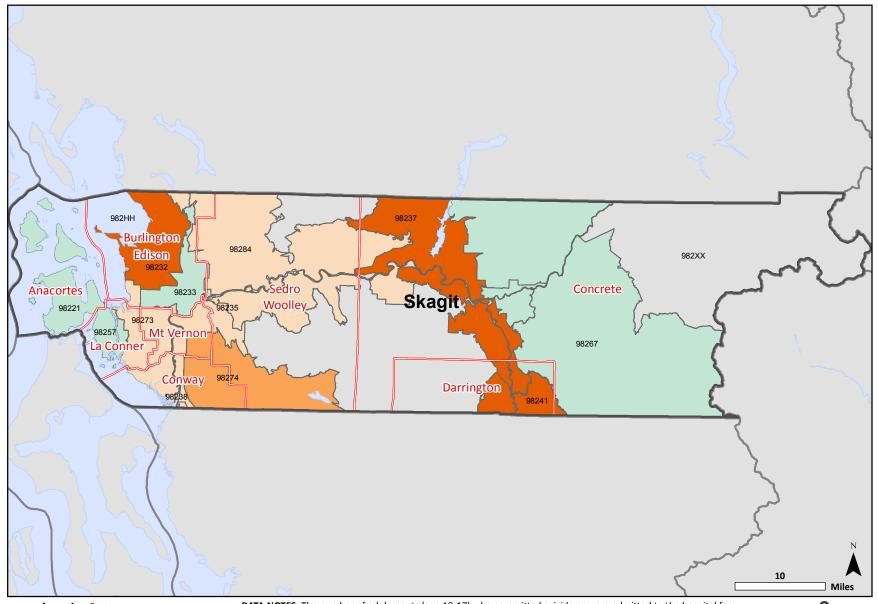
SOURCES: DSHS Research and Data Analysis, Community Outcome and Risk Evaluation Geographic Information System (CORE-GIS). County, School District, and ZCTA boundaries from US Census Bureau 2009 TIGER files.

Washington State Department of Social & Health Services

RDA Research & Data Analysis Division January 31, 2011

Suicide and Suicide Attempts (Age 10-17)

by Zip Code Tabulation Area (ZCTA), Skagit County, 2009



Rate compared to the State



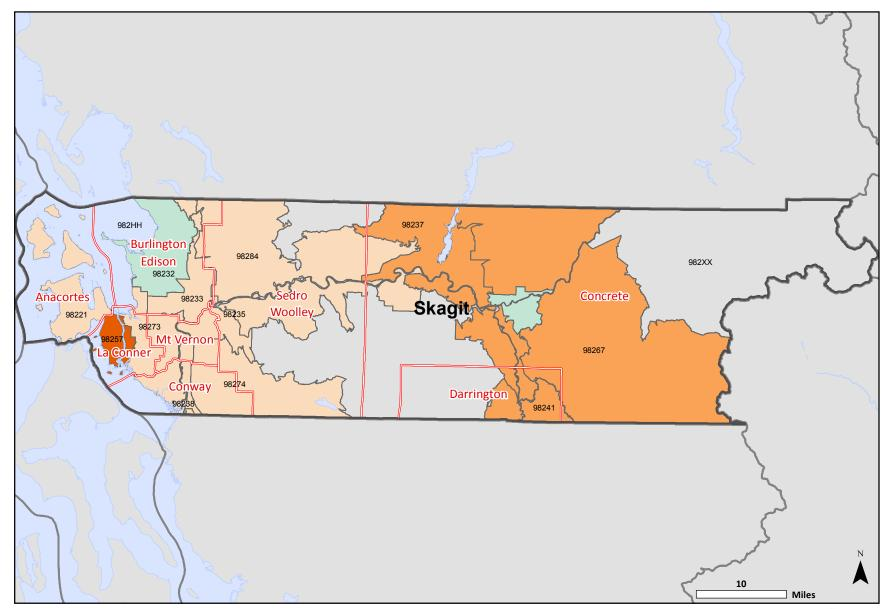
DATA NOTES: The number of adolescents (age 10-17) who committed suicide or were admitted to the hospital for suicide attempts, per 100,000 adolescents (age 10-17). Suicides are based on death certificate information. Suicide attempts are based on hospital admissions, but do not include admissions to federal hospitals. ZCTAs are generalized area representations of ZIP Code service routes developed by the Census Bureau for tabulating summary data from Census 2000.

SOURCES: DSHS Research and Data Analysis, Community Outcome and Risk Evaluation Geographic Information System (CORE-GIS). County, School District, and ZCTA boundaries from US Census Bureau 2009 TIGER files.

Department of Socia & Health Services

Victims of Child Abuse and Neglect in Accepted Referrals

by Zip Code Tabulation Area (ZCTA), Skagit County, 2009



Rate compared to the State



DATA NOTES: The annual number of children (age birth-17) identified as victims in reports to Child Protective Services that were accepted for further action, per 1,000 children (age birth-17). Children are counted more than once if they are reported as a victim more than once during the year. A 'referral' is a report of suspected child abuse. ZCTAs are generalized area representations of ZIP Code service routes developed by the Census Bureau for tabulating summary data from Census 2000.

SOURCES: DSHS Research and Data Analysis, Community Outcome and Risk Evaluation Geographic Information System (CORE-GIS). County, School District, and ZCTA boundaries from US Census Bureau 2009 TIGER files.

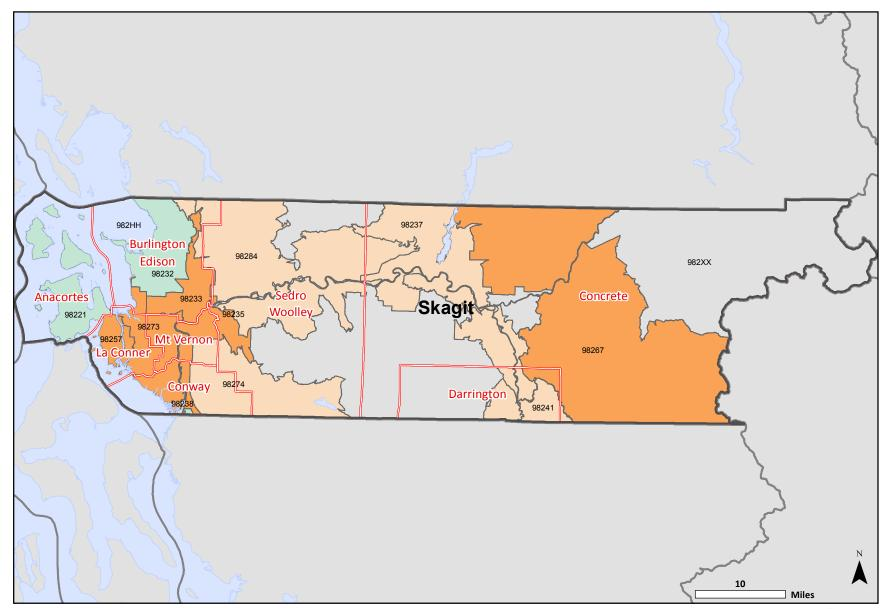
Department of Socia & Health Services

ington State

Analysis Division January 26, 2011

Temporary Assistance to Needy Families (TANF), Child Recipients

by Zip Code Tabulation Area (ZCTA), Skagit County, 2009



Rate compared to the State



DATA NOTES: The yearly number of children (age birth-17) participating in Aid to Families (AFDC/TANF) programs in the fiscal year, per 1,000 children (age birth-17). ZCTAs are generalized area representations of ZIP Code service routes developed by the Census Bureau for tabulating summary data from Census 2000.

SOURCES: DSHS Research and Data Analysis, Community Outcome and Risk Evaluation Geographic Information System (CORE-GIS). County, School District, and ZCTA boundaries from US Census Bureau 2009 TIGER files.

RDA Research & Data Analysis Division

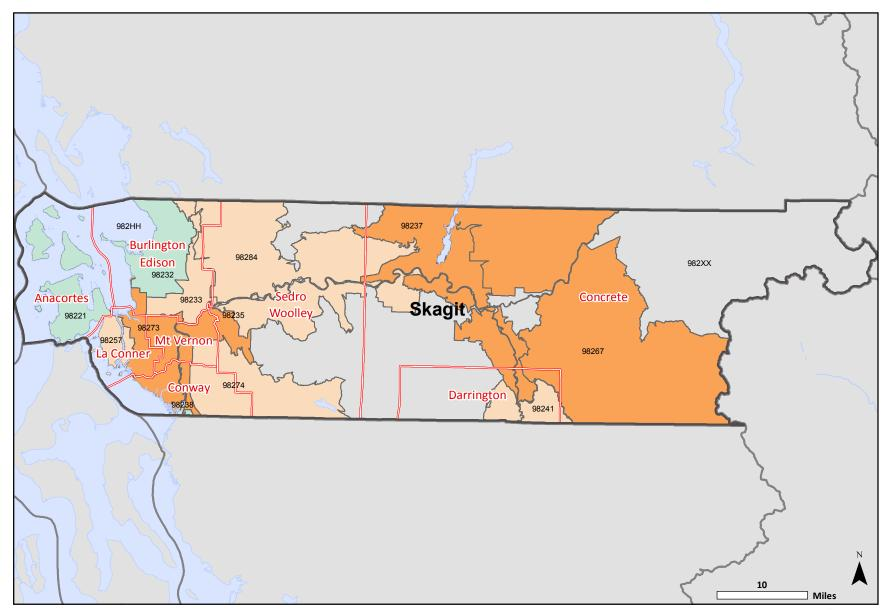
shington State

Department of Social

& Health Services

Food Stamp Recipients (All Ages)

by Zip Code Tabulation Area (ZCTA), Skagit County, 2009



Rate compared to the State



DATA NOTES: The number of persons (all ages) receiving food stamps in the fiscal year, per 1,000 persons (all ages). ZCTAs are generalized area representations of ZIP Code service routes developed by the Census Bureau for tabulating summary data from Census 2000.

SOURCES: DSHS Research and Data Analysis, Community Outcome and Risk Evaluation Geographic Information System (CORE-GIS). County, School District, and ZCTA boundaries from US Census Bureau 2009 TIGER files.

Department of Social & Health Services

Analysis Division January 26, 2011