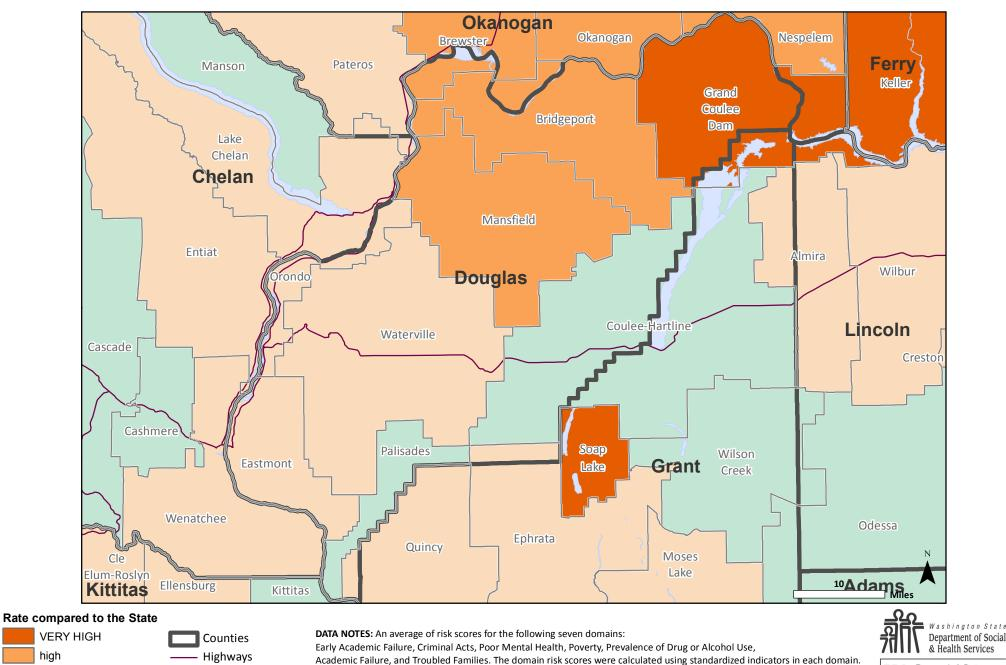
## **Composite Risk Score**

by School District, Douglas County, 2009



RDA Research & Data Analysis Division

SOURCES: DSHS Research and Data Analysis, Community Outcome and Risk Evaluation Geographic Information System (CORE-GIS)

high

average

low or very low

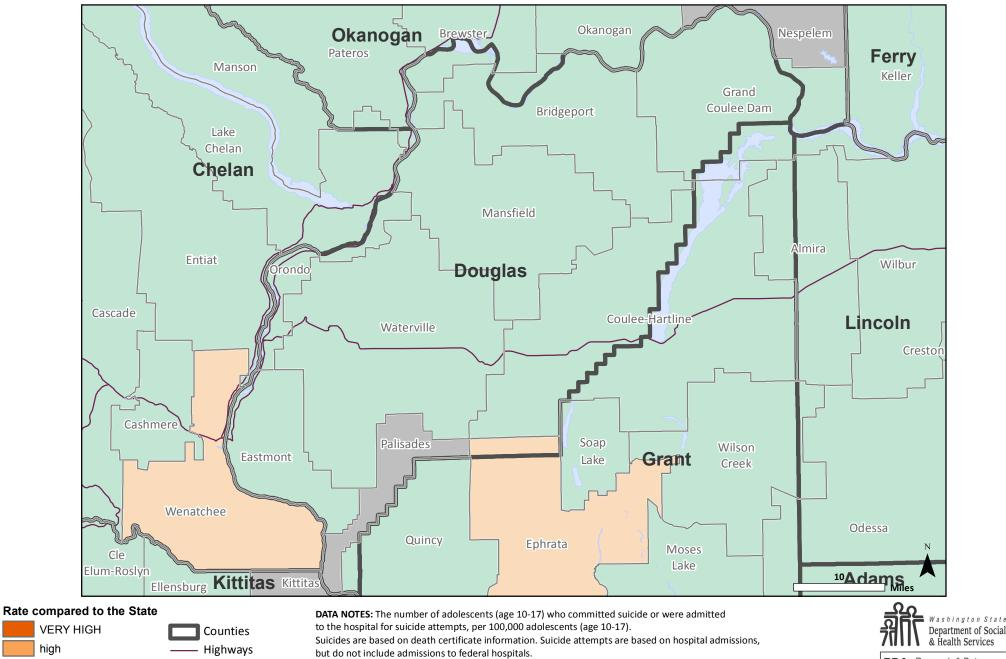
Water

Not applicable

January 21, 2011

# Suicide and Suicide Attempts (Age 10-17)

by School District, Douglas County, 2009



RDA Research & Data Analysis Division January 21, 2011

SOURCES: Washington State Department of Health,

high

average

low or very low

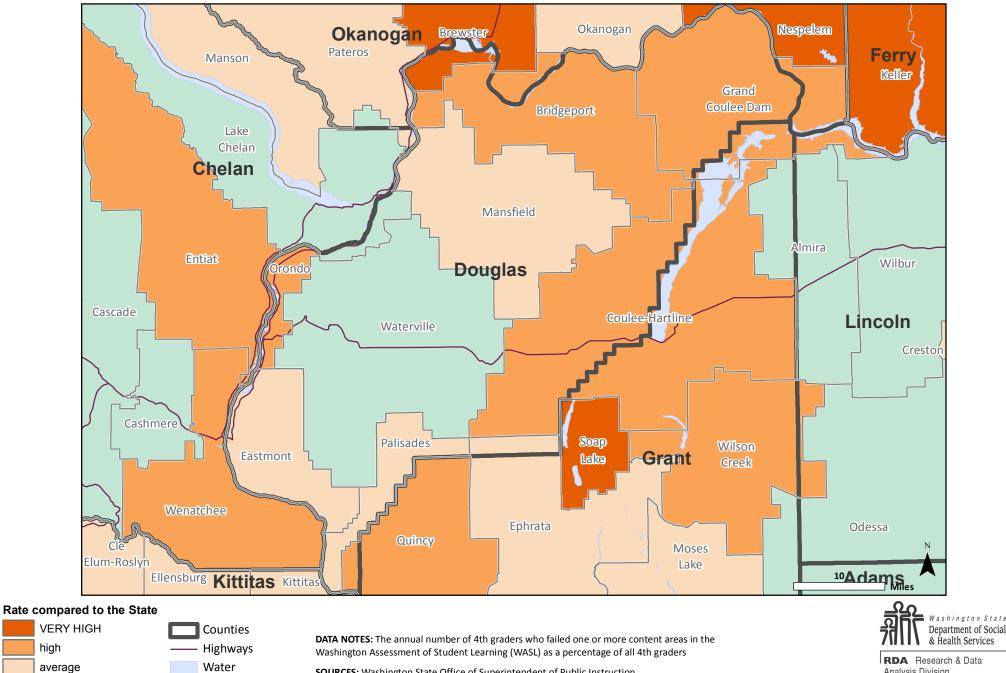
Water

Not applicable

Comprehensive Hospital Abstract Reporting System (CHARS), Death Certificate Data, Population Estimates

### **Poor Academic Performance, Grade 4**

by School District, Douglas County, 2009



SOURCES: Washington State Office of Superintendent of Public Instruction, Instructional Programs, Curriculum and Assessment.

high

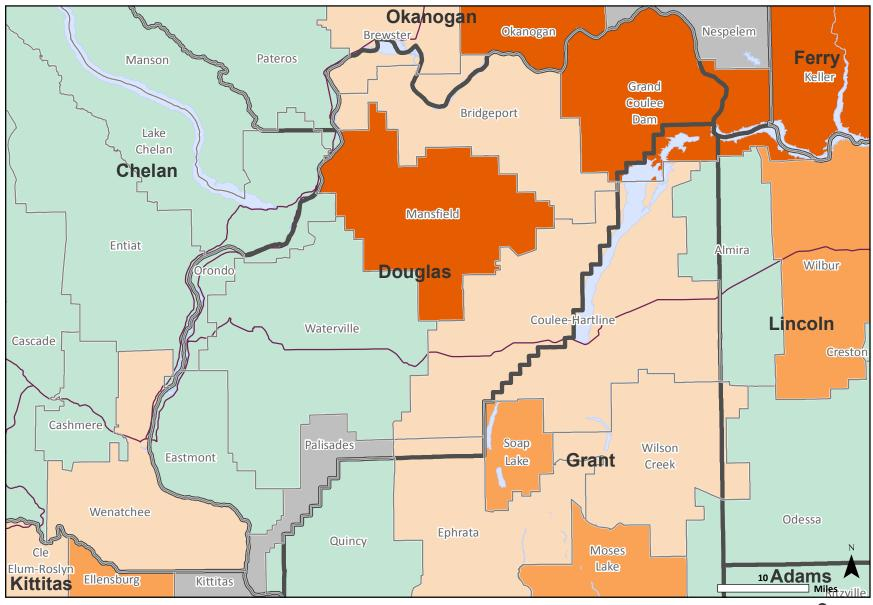
low or very low

Not applicable

RDA Research & Data Analysis Division January 21, 2011

## Victims of Child Abuse and Neglect in Accepted Referrals

by School District, Douglas County, 2009



#### Rate compared to the State



**DATA NOTES:** The annual number of children (age birth-17) identified as victims in reports to Child Protective Services that were accepted for further action, per 1,000 children (age birth-17). Children are counted more than once if they are reported as a victim more than once during the year. A 'referral' is a report of suspected child abuse.

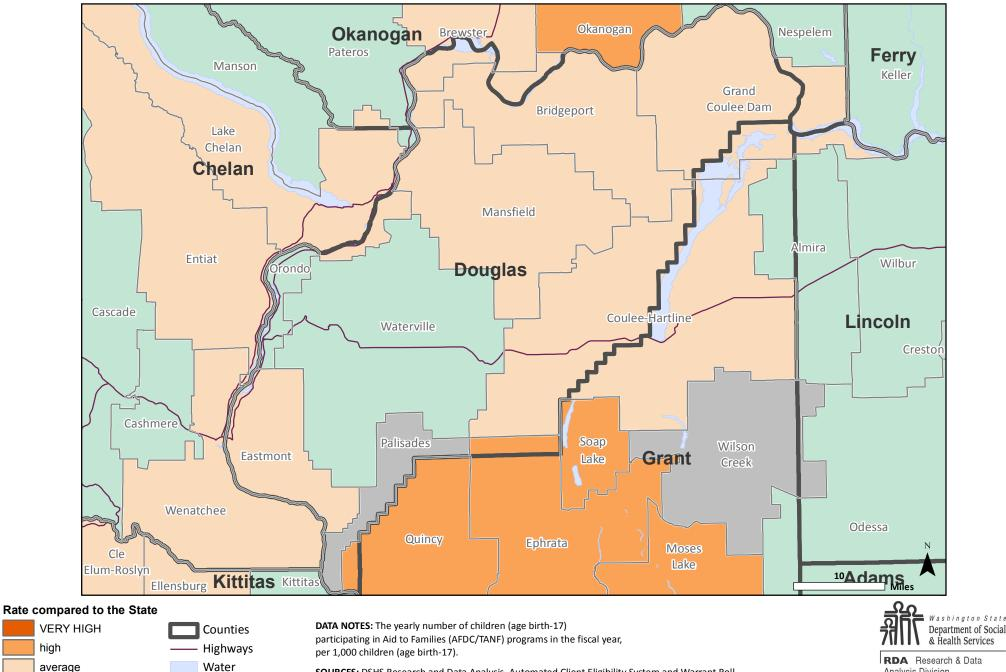
**SOURCES:** DSHS Children's Administration, Administrative Services, FamLink Data Warehouse. Population Estimates: Washington State Department of Health **RDA** Research & Data Analysis Division

'ashington State

Department of Social

## Temporary Assistance to Needy Families (TANF), Child Recipients

by School District, Douglas County, 2009



Analysis Division January 21, 2011

SOURCES: DSHS Research and Data Analysis, Automated Client Eligibility System and Warrant Roll. Population Estimates: Washington State Department of Health

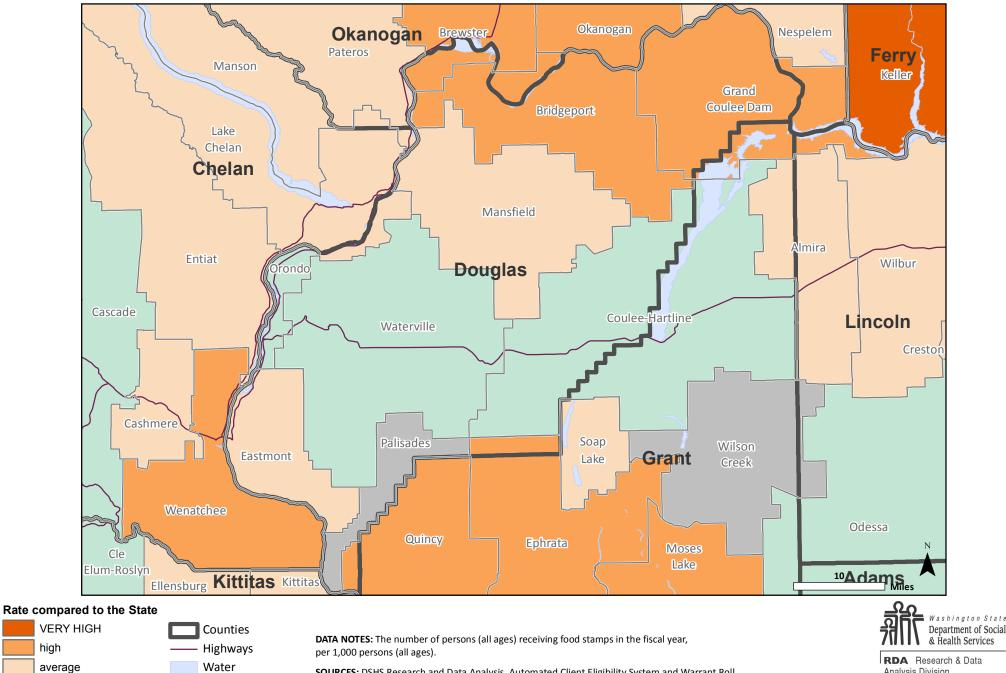
high

low or very low

Not applicable

## Food Stamp Recipients (All Ages)

by School District, Douglas County, 2009



SOURCES: DSHS Research and Data Analysis, Automated Client Eligibility System and Warrant Roll. Population Estimates: Washington State Department of Health

high

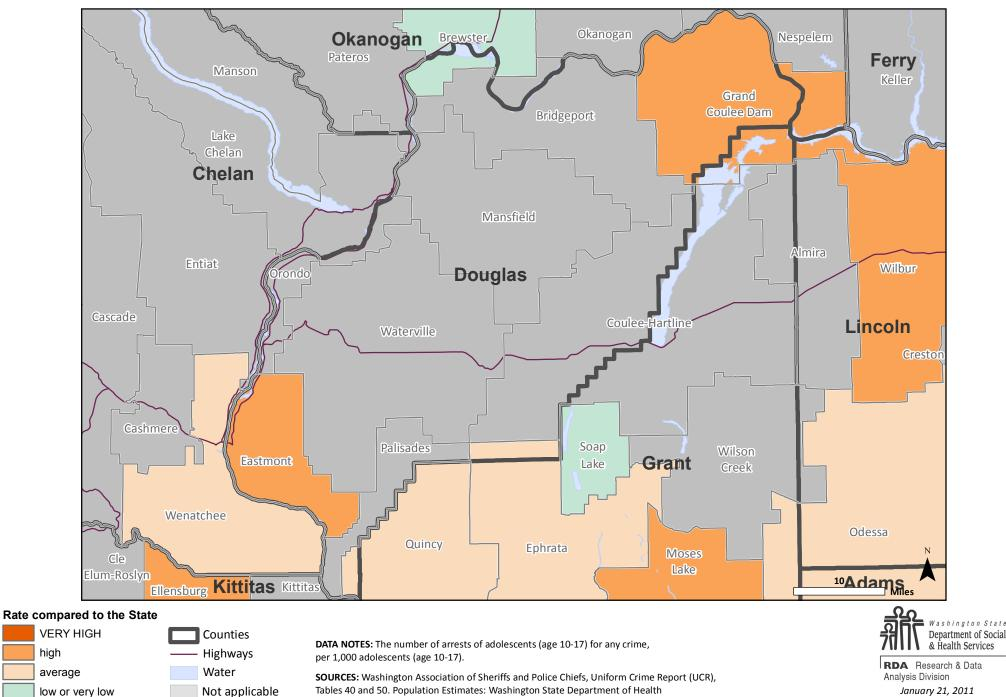
low or very low

Not applicable

RDA Research & Data Analysis Division January 21, 2011

# Total Arrests (Age 10-17)

by School District, Douglas County, 2009

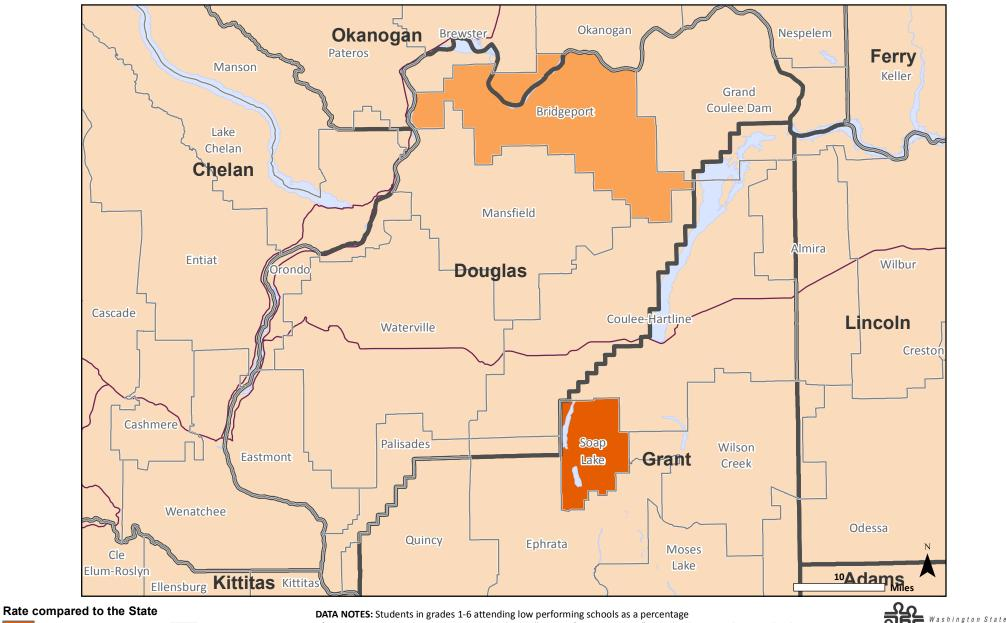



high

January 21, 2011

## **Students in Low Performing Schools, Grades 1-6**

by School District, Douglas County, 2009





of all students enrolled in grades 1-6 in the district."Low Performing Schools" include all Tier I and Tier II schools, and the bottom 5 percent of Tier III schools on the Washington state's School Improvement List (http://www.k12.wa.us/Improvement/FederalGrants/SchoolImprovementListTierI-II-%20IIISchools.pdf).

RDA Research & Data Analysis Division

Department of Social

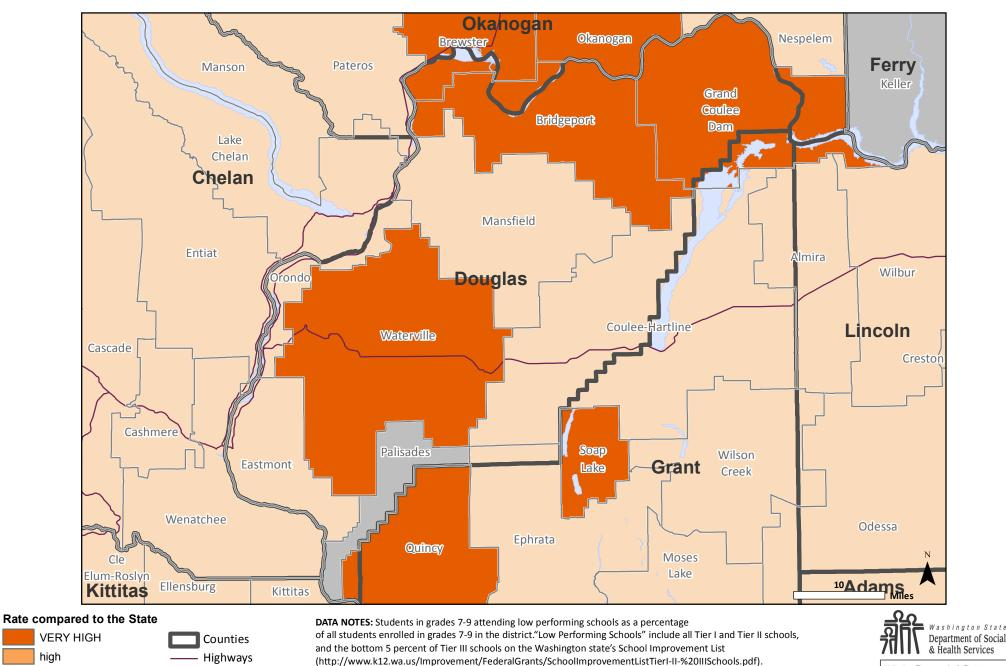
& Health Services

SOURCES: Washington State Office of Superintendent of Public Instruction.

January 21, 2011

## **Students in Low Performing Schools, Grades 7-9**

by School District, Douglas County, 2009



RDA Research & Data Analysis Division January 21, 2011

SOURCES: Washington State Office of Superintendent of Public Instruction.

high

average

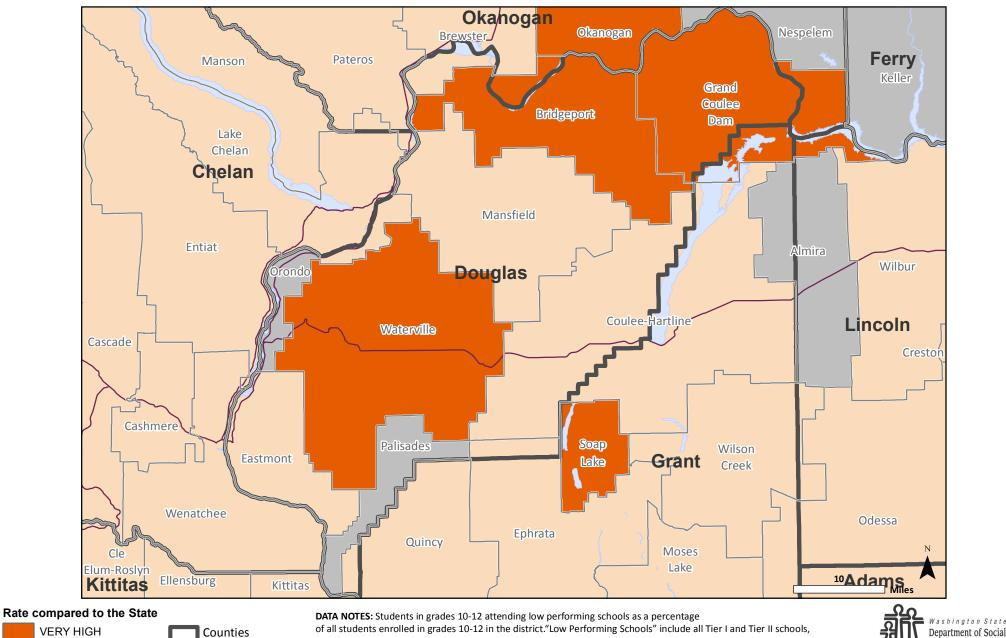
low or very low

Water

Not applicable

## Students in Low Performing Schools, Grades 10-12

by School District, Douglas County, 2009



and the bottom 5 percent of Tier III schools on the Washington state's School Improvement List (http://www.k12.wa.us/Improvement/FederalGrants/SchoolImprovementListTierI-II-%20IIISchools.pdf).

RDA Research & Data Analysis Division

& Health Services

SOURCES: Washington State Office of Superintendent of Public Instruction.

high

average

low or very low

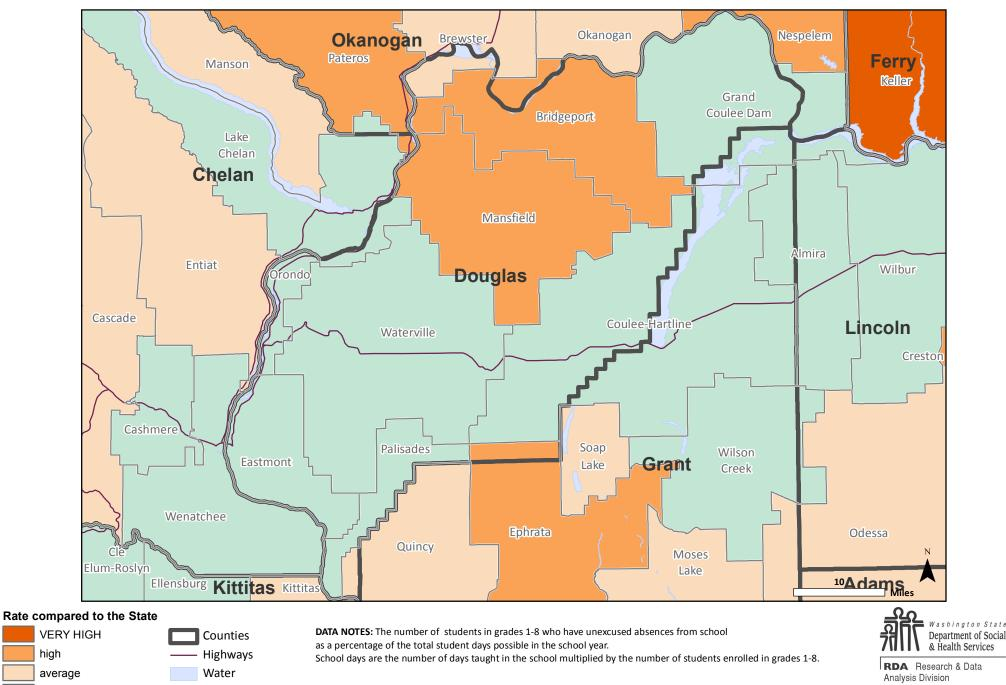
Highways

Not applicable

Water

## Absenteeism, Grades 1-8

by School District, Douglas County, 2009



January 21, 2011

SOURCES: Washington State Office of Superintendent of Public Instruction.

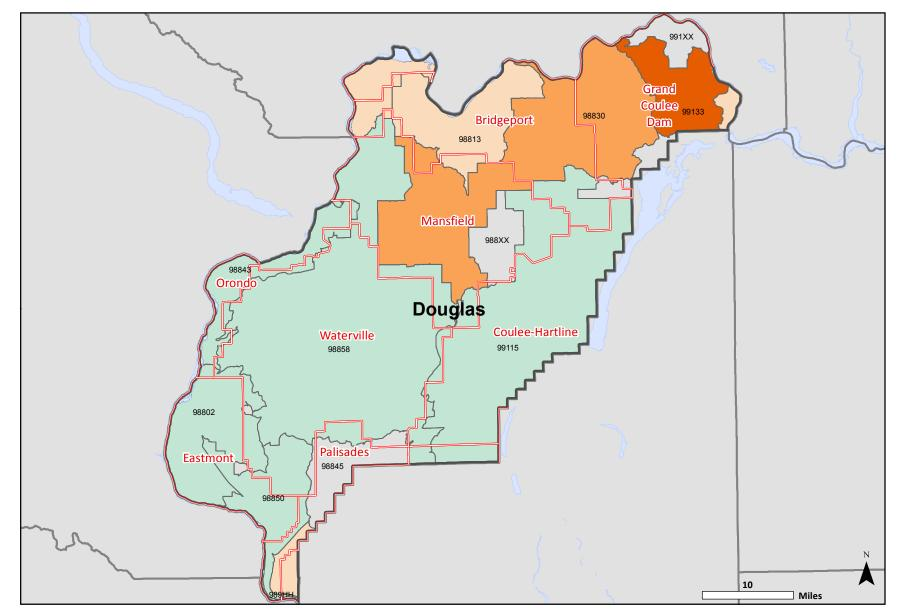
high

low or very low

Not applicable

### **Composite Risk Score**

by Zip Code Tabulation Area (ZCTA), Douglas County, 2009



#### Rate compared to the State



**DATA NOTES:** Composite Risk Score is an average of risk scores for the following three domains: Poor Mental Health, Economic Deprivation, and Troubled Families. The domain risk scores were calculated using standardized indicators in each domain. Composite Risk Score for each ZCTA is mapped based on the standard deviations from the mean score. ZCTAs are generalized area representations of ZIP Code service routes developed by the Census Bureau for tabulating summary data from Census 2000.

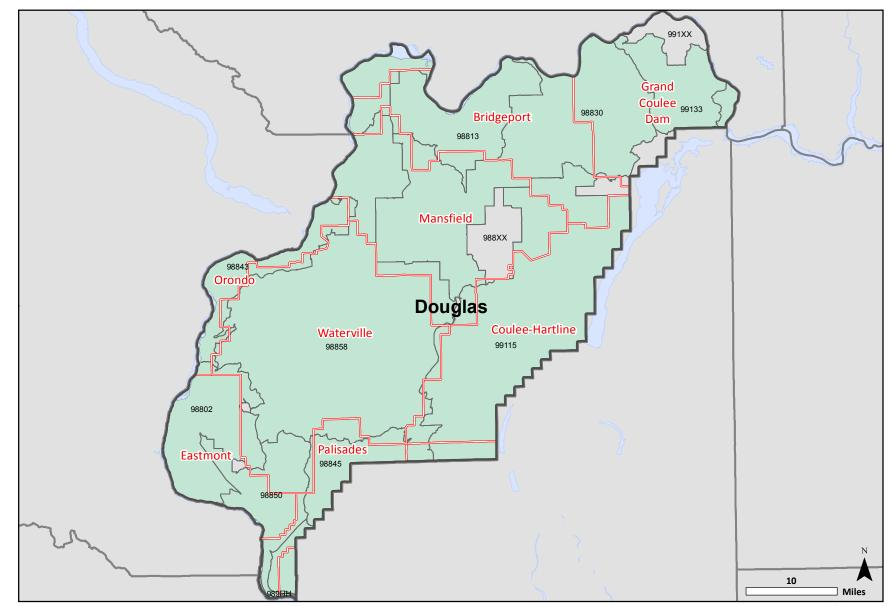
**SOURCES:** DSHS Research and Data Analysis, Community Outcome and Risk Evaluation Geographic Information System (CORE-GIS). County, School District, and ZCTA boundaries from US Census Bureau 2009 TIGER files.



RDA Research & Data Analysis Division January 31, 2011

## Suicide and Suicide Attempts (Age 10-17)

by Zip Code Tabulation Area (ZCTA), Douglas County, 2009



#### Rate compared to the State



DATA NOTES: The number of adolescents (age 10-17) who committed suicide or were admitted to the hospital for suicide attempts, per 100,000 adolescents (age 10-17). Suicides are based on death certificate information. Suicide attempts are based on hospital admissions, but do not include admissions to federal hospitals. ZCTAs are generalized area representations of ZIP Code service routes developed by the Census Bureau for tabulating summary data from Census 2000.

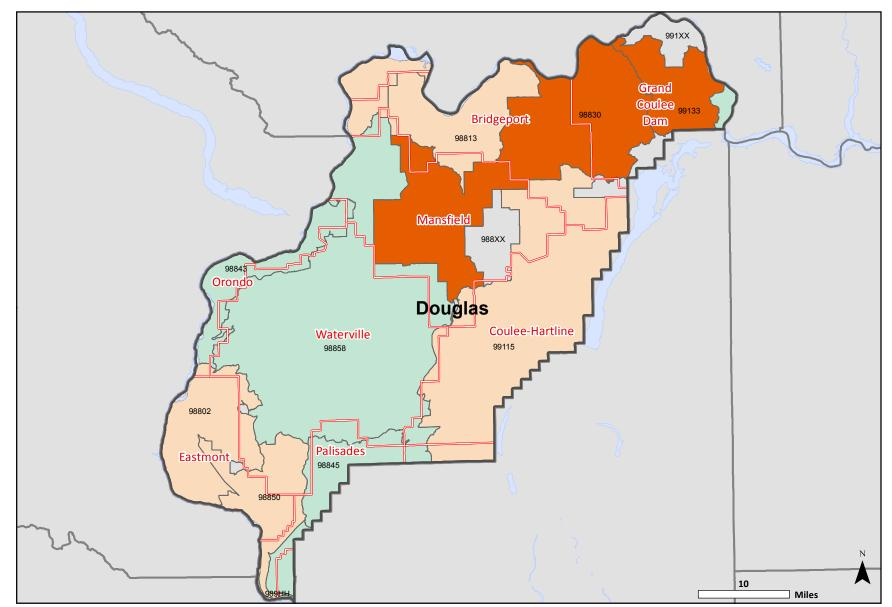
**SOURCES:** DSHS Research and Data Analysis, Community Outcome and Risk Evaluation Geographic Information System (CORE-GIS). County, School District, and ZCTA boundaries from US Census Bureau 2009 TIGER files.



RDA Research & Data Analysis Division January 26, 2011

### Victims of Child Abuse and Neglect in Accepted Referrals

by Zip Code Tabulation Area (ZCTA), Douglas County, 2009



### Rate compared to the State



**DATA NOTES:** The annual number of children (age birth-17) identified as victims in reports to Child Protective Services that were accepted for further action, per 1,000 children (age birth-17). Children are counted more than once if they are reported as a victim more than once during the year. A 'referral' is a report of suspected child abuse. ZCTAs are generalized area representations of ZIP Code service routes developed by the Census Bureau for tabulating summary data from Census 2000.

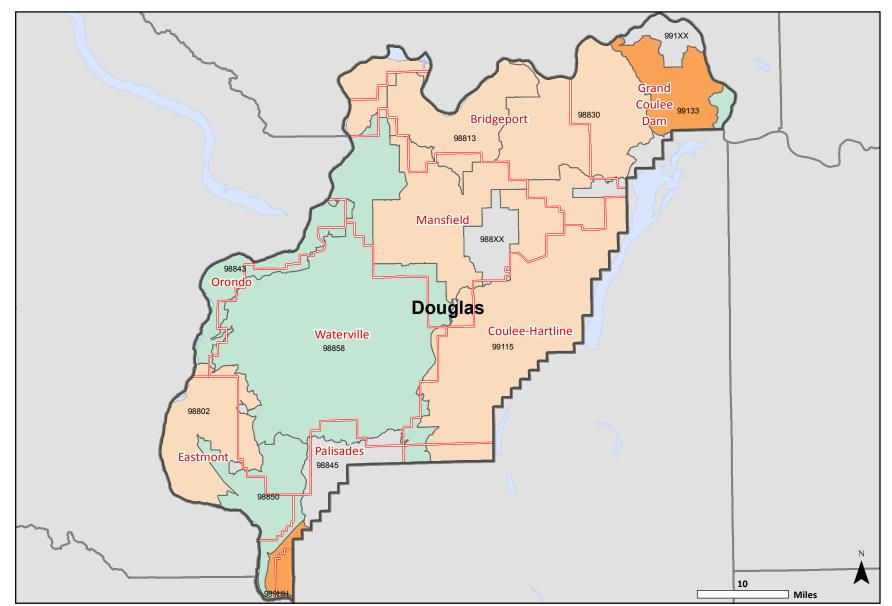
**SOURCES:** DSHS Research and Data Analysis, Community Outcome and Risk Evaluation Geographic Information System (CORE-GIS). County, School District, and ZCTA boundaries from US Census Bureau 2009 TIGER files.

Washington State Department of Social & Health Services

RDA Research & Data Analysis Division January 26, 2011

## Temporary Assistance to Needy Families (TANF), Child Recipients

by Zip Code Tabulation Area (ZCTA), Douglas County, 2009



### Rate compared to the State



**DATA NOTES:** The yearly number of children (age birth-17) participating in Aid to Families (AFDC/TANF) programs in the fiscal year, per 1,000 children (age birth-17). ZCTAs are generalized area representations of ZIP Code service routes developed by the Census Bureau for tabulating summary data from Census 2000.

**SOURCES:** DSHS Research and Data Analysis, Community Outcome and Risk Evaluation Geographic Information System (CORE-GIS). County, School District, and ZCTA boundaries from US Census Bureau 2009 TIGER files.

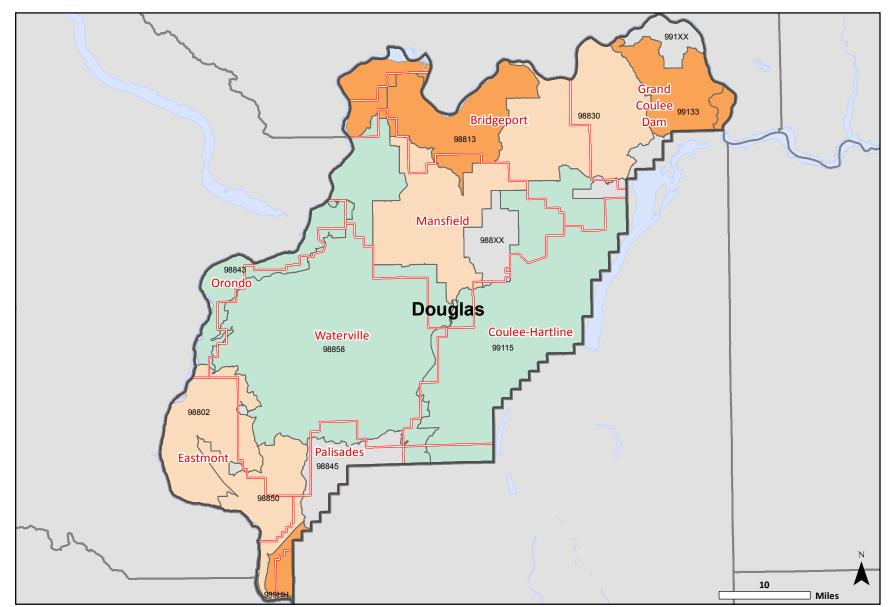
Department of Social & Health Services

January 25, 2011

ashington State

### Food Stamp Recipients (All Ages)

by Zip Code Tabulation Area (ZCTA), Douglas County, 2009



### Rate compared to the State



**DATA NOTES:** The number of persons (all ages) receiving food stamps in the fiscal year, per 1,000 persons (all ages). ZCTAs are generalized area representations of ZIP Code service routes developed by the Census Bureau for tabulating summary data from Census 2000.

**SOURCES:** DSHS Research and Data Analysis, Community Outcome and Risk Evaluation Geographic Information System (CORE-GIS). County, School District, and ZCTA boundaries from US Census Bureau 2009 TIGER files.

Washington State Department of Social & Health Services

RDA Research & Data Analysis Division January 26, 2011