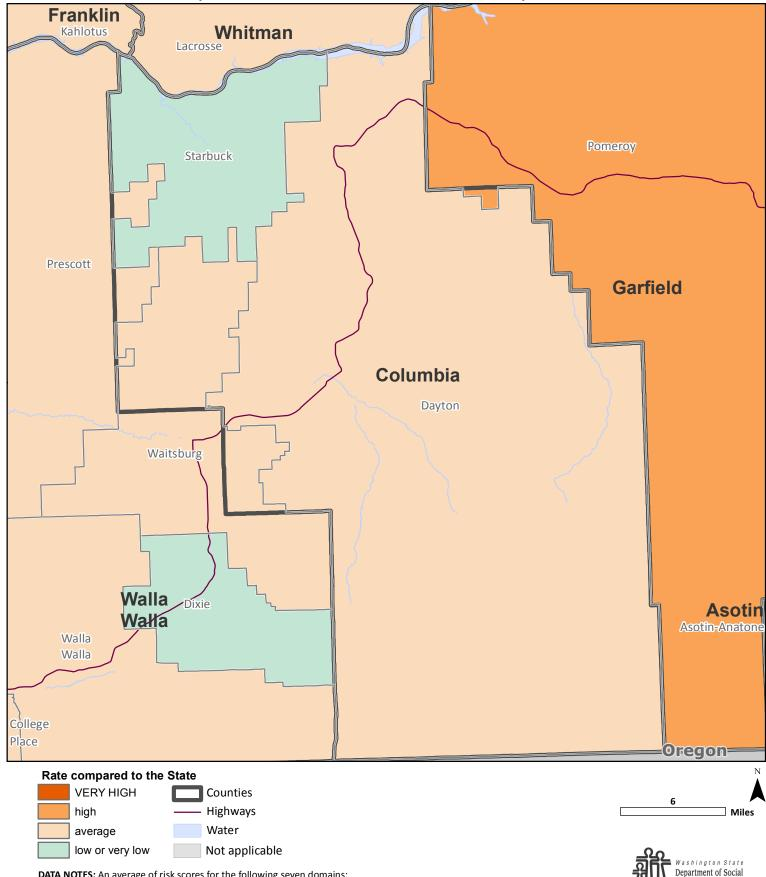
### **Composite Risk Score**

by School District, Columbia County, 2009



**DATA NOTES:** An average of risk scores for the following seven domains: Early Academic Failure, Criminal Acts, Poor Mental Health, Poverty, Prevalence of Drug or Alcohol Use, Academic Failure, and Troubled Families. The domain risk scores were calculated using standardized indicators in each domain.

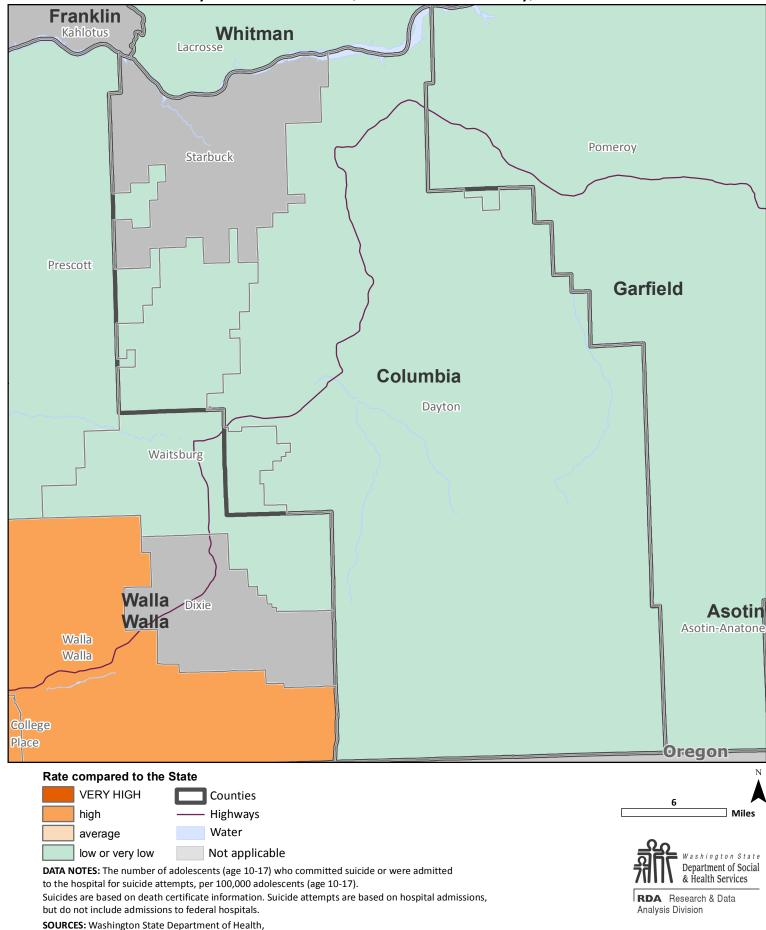
SOURCES: DSHS Research and Data Analysis, Community Outcome and Risk Evaluation Geographic Information System (CORE-GIS)



RDA Research & Data Analysis Division

## Suicide and Suicide Attempts (Age 10-17)

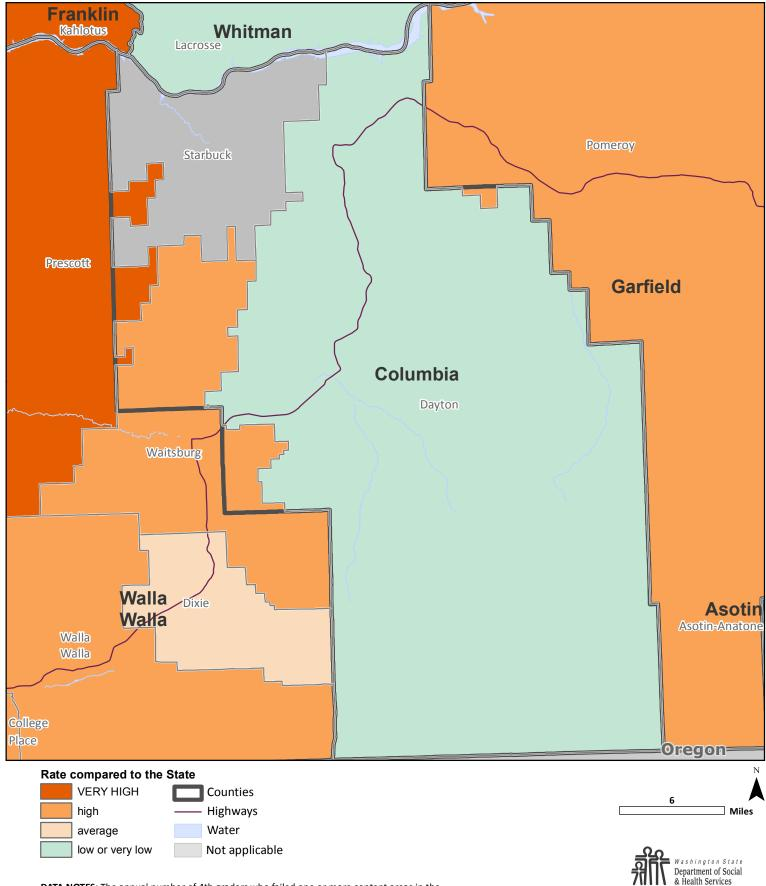
by School District, Columbia County, 2009



Comprehensive Hospital Abstract Reporting System (CHARS), Death Certificate Data, Population Estimates

#### Poor Academic Performance, Grade 4

by School District, Columbia County, 2009



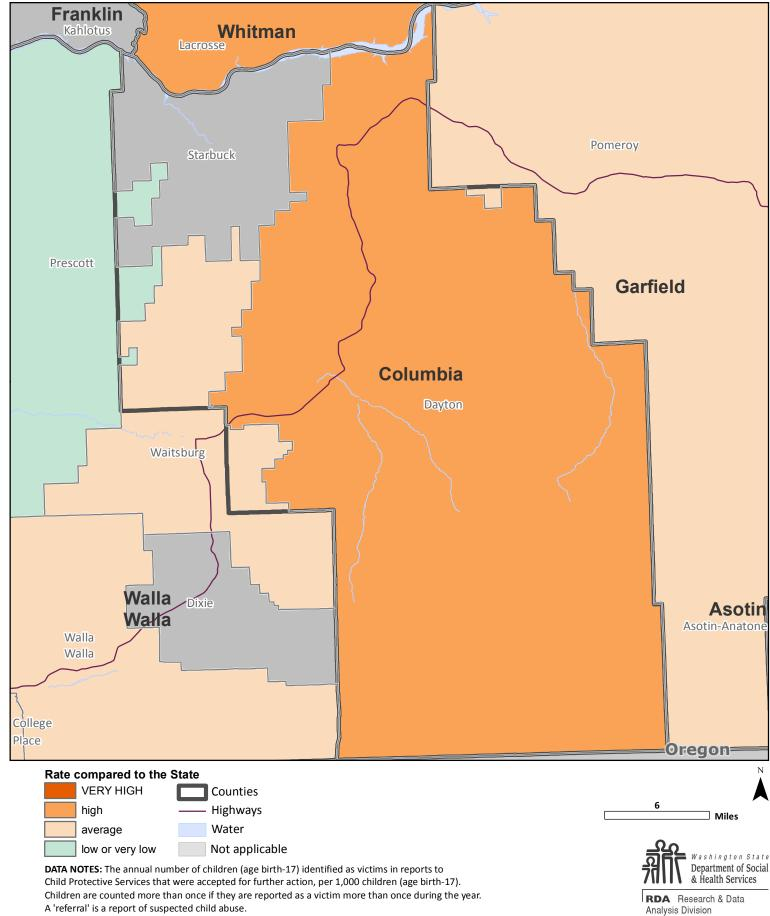
**DATA NOTES:** The annual number of 4th graders who failed one or more content areas in the Washington Assessment of Student Learning (WASL) as a percentage of all 4th graders

**SOURCES:** Washington State Office of Superintendent of Public Instruction, Instructional Programs, Curriculum and Assessment.

RDA Research & Data

#### Victims of Child Abuse and Neglect in Accepted Referrals

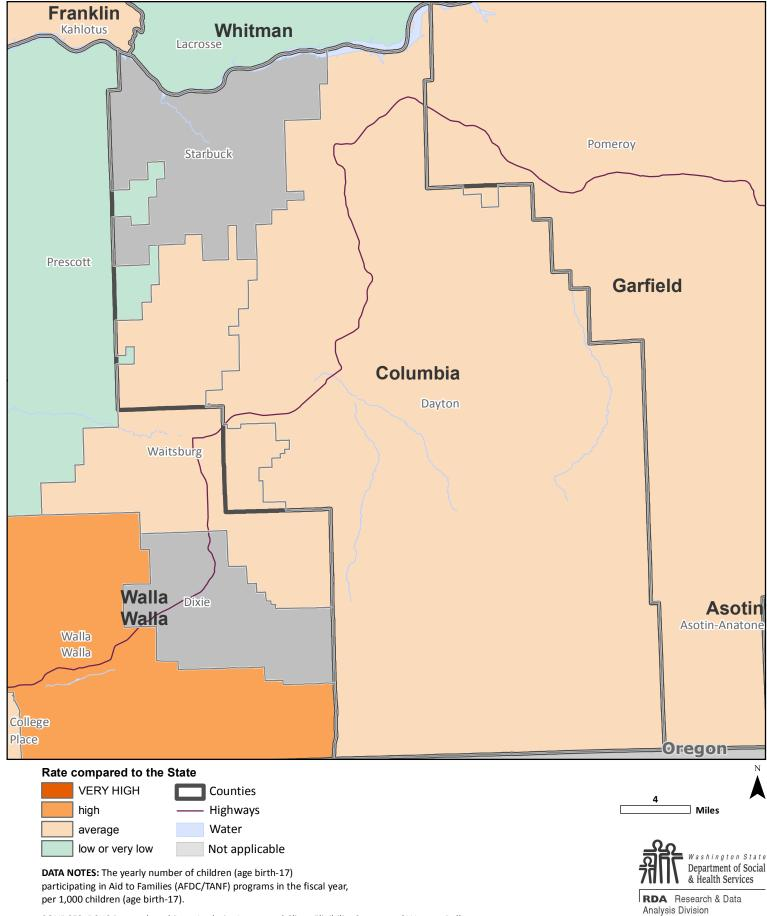
by School District, Columbia County, 2009



**SOURCES:** DSHS Children's Administration, Administrative Services, FamLink Data Warehouse. Population Estimates: Washington State Department of Health

#### Temporary Assistance to Needy Families (TANF), Child Recipients

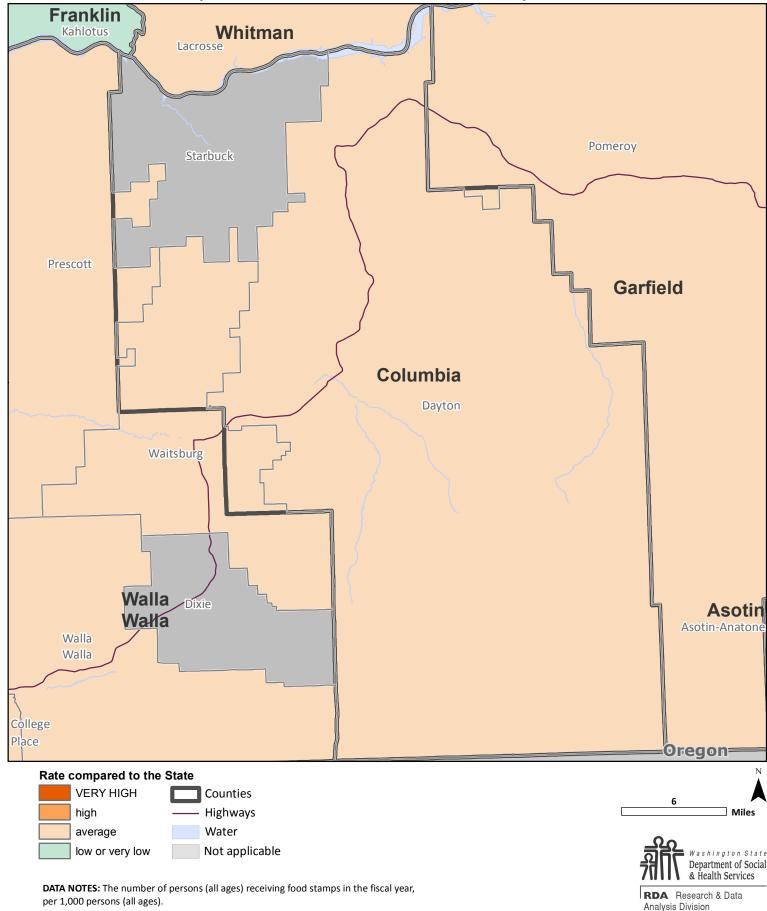
by School District, Columbia County, 2009



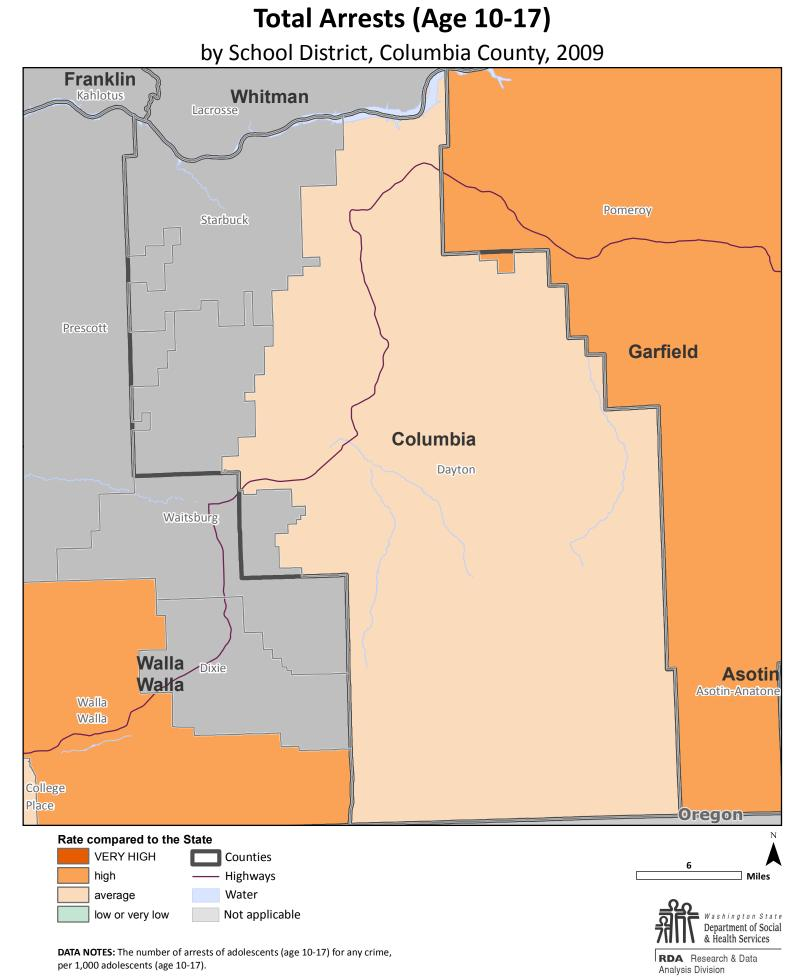
**SOURCES:** DSHS Research and Data Analysis, Automated Client Eligibility System and Warrant Roll. Population Estimates: Washington State Department of Health

## Food Stamp Recipients (All Ages)

by School District, Columbia County, 2009



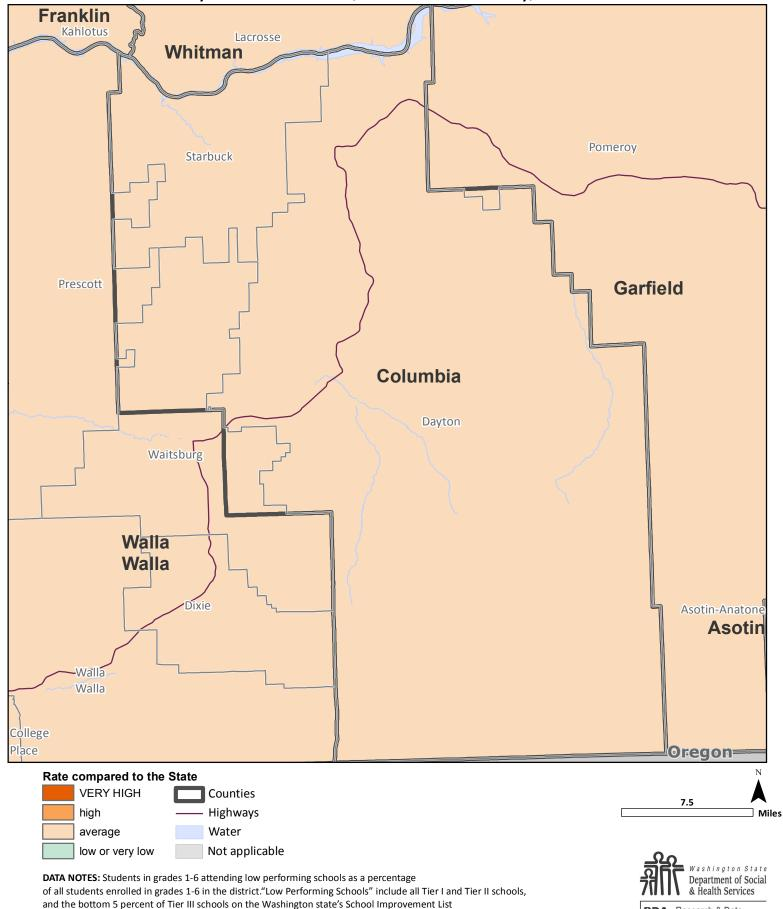
**SOURCES:** DSHS Research and Data Analysis, Automated Client Eligibility System and Warrant Roll. Population Estimates: Washington State Department of Health



**SOURCES:** Washington Association of Sheriffs and Police Chiefs, Uniform Crime Report (UCR), Tables 40 and 50. Population Estimates: Washington State Department of Health

### **Students in Low Performing Schools, Grades 1-6**

by School District, Columbia County, 2009

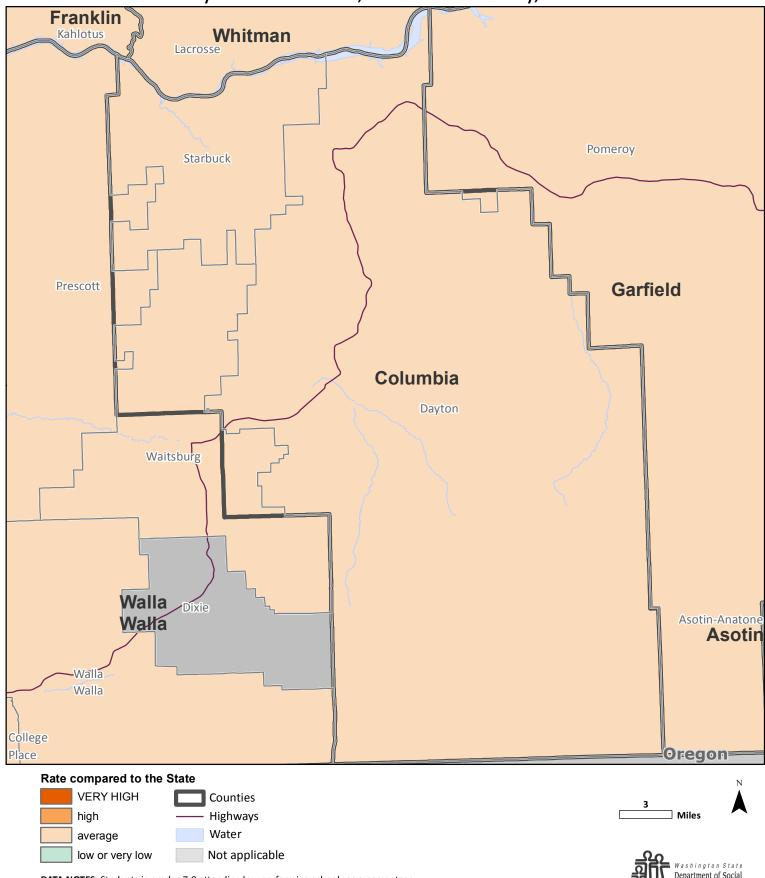


SOURCES: Washington State Office of Superintendent of Public Instruction.

(http://www.k12.wa.us/Improvement/FederalGrants/SchoolImprovementListTierI-II-%20IIISchools.pdf).

### Students in Low Performing Schools, Grades 7-9

by School District, Columbia County, 2009



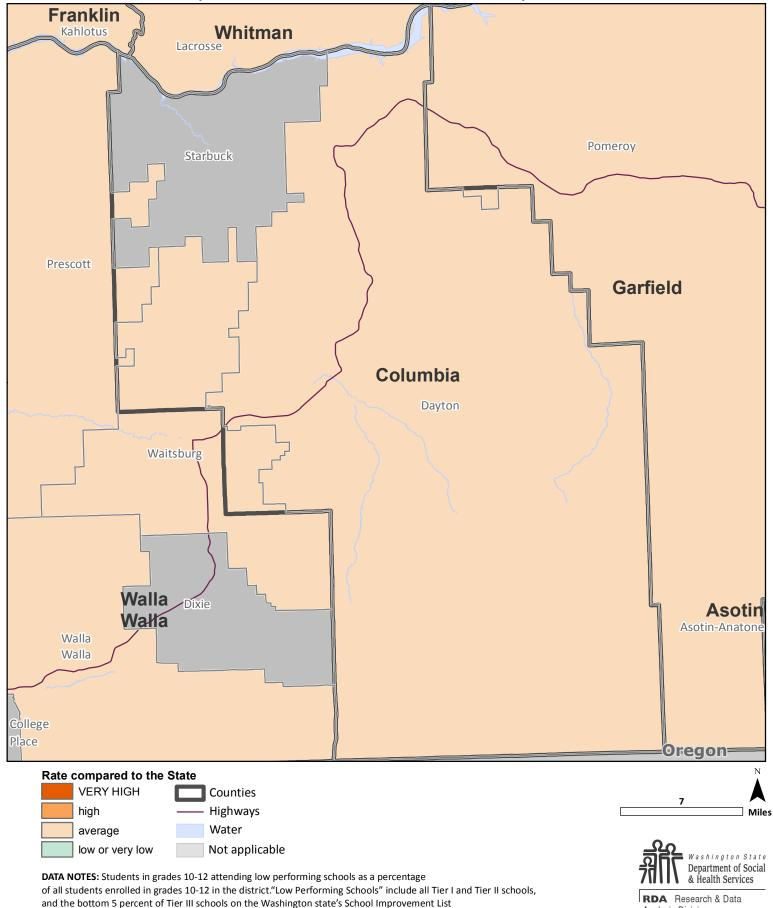
**DATA NOTES:** Students in grades 7-9 attending low performing schools as a percentage of all students enrolled in grades 7-9 in the district."Low Performing Schools" include all Tier I and Tier II schools, and the bottom 5 percent of Tier III schools on the Washington state's School Improvement List (http://www.k12.wa.us/Improvement/FederalGrants/SchoolImprovementListTierI-II-%20IIISchools.pdf).



SOURCES: Washington State Office of Superintendent of Public Instruction.

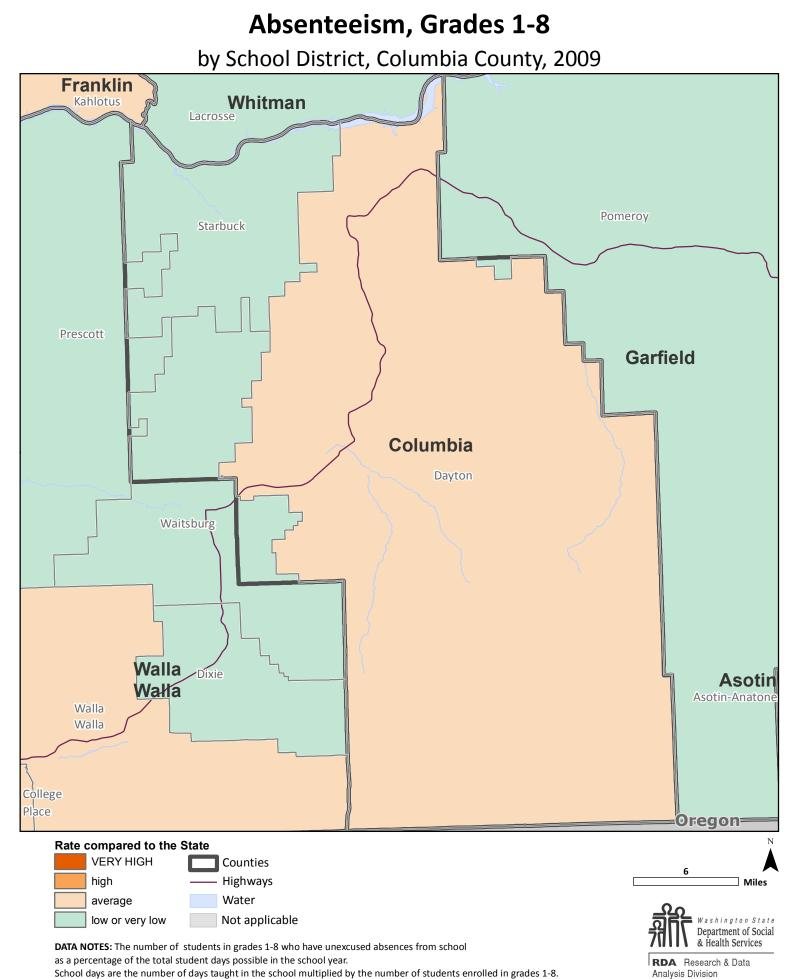
### **Students in Low Performing Schools, Grades 10-12**

by School District, Columbia County, 2009



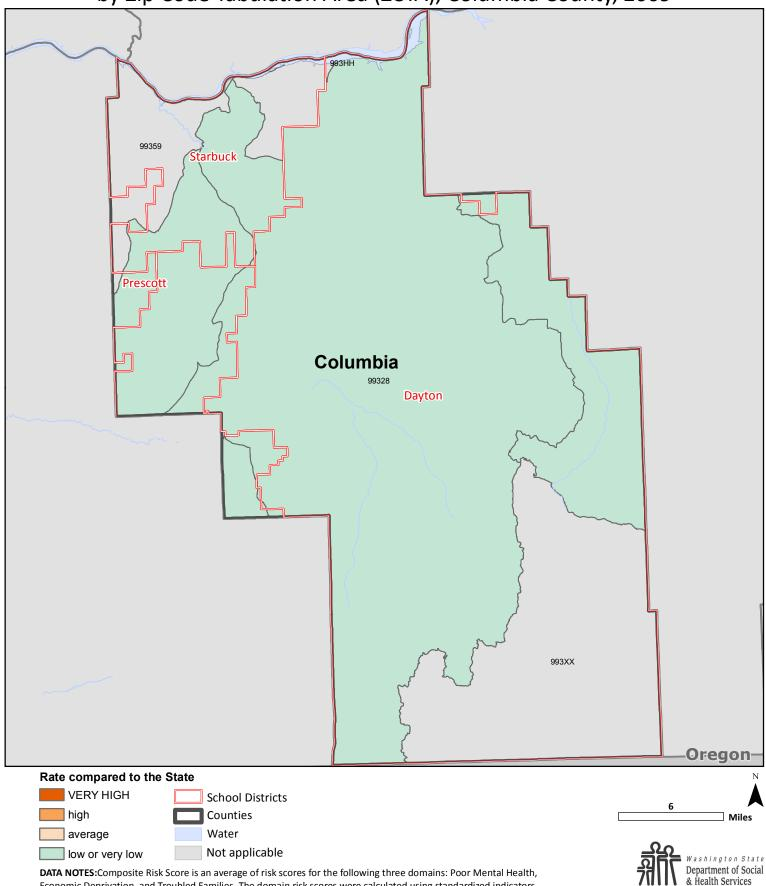
SOURCES: Washington State Office of Superintendent of Public Instruction.

(http://www.k12.wa.us/Improvement/FederalGrants/SchoolImprovementListTierI-II-%20IIISchools.pdf).



#### **Composite Risk Score**

by Zip Code Tabulation Area (ZCTA), Columbia County, 2009



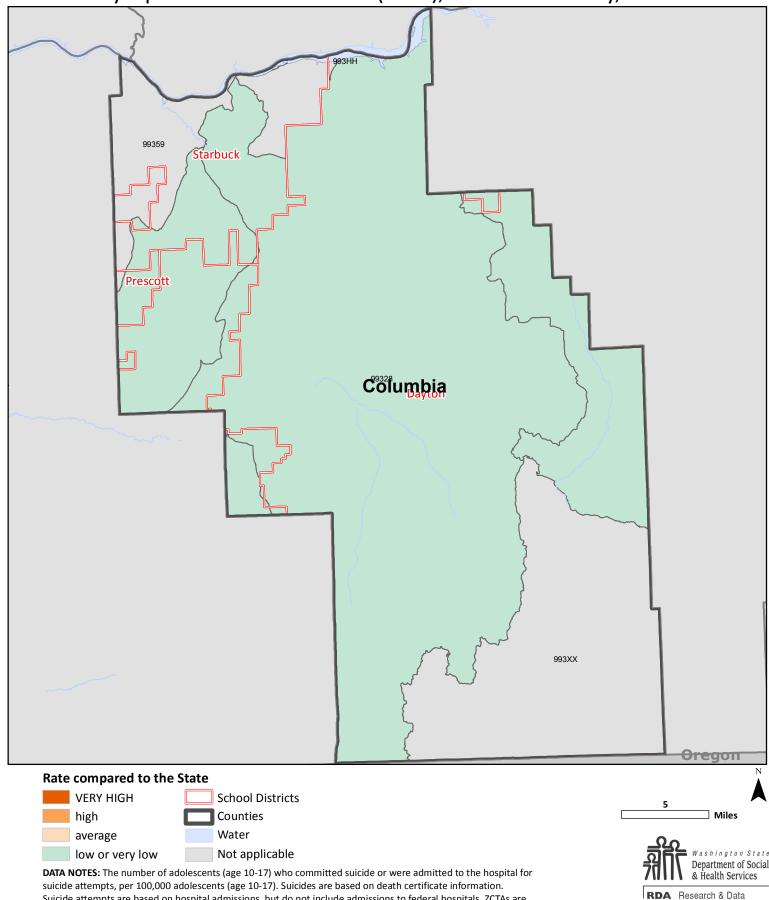
DATA NOTES: Composite Risk Score is an average of risk scores for the following three domains: Poor Mental Health, Economic Deprivation, and Troubled Families. The domain risk scores were calculated using standardized indicators in each domain. Composite Risk Score for each ZCTA is mapped based on the standard deviations from the mean score. ZCTAs are generalized area representations of ZIP Code service routes developed by the Census Bureau for tabulating summary data from Census 2000.

**SOURCES:** DSHS Research and Data Analysis, Community Outcome and Risk Evaluation Geographic Information System (CORE-GIS). County, School District, and ZCTA boundaries from US Census Bureau 2009 TIGER files.

RDA Research & Data

## Suicide and Suicide Attempts (Age 10-17)

by Zip Code Tabulation Area (ZCTA), Columbia County, 2009



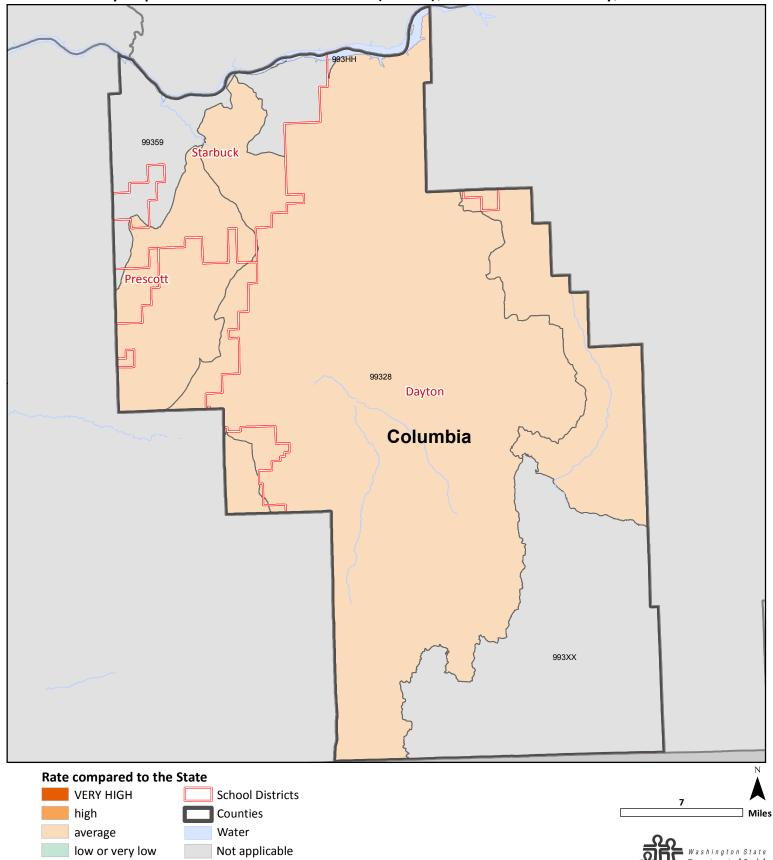
Suicide attempts, per 100,000 adolescents (age 10-17). Suicides are based on death certificate information. Suicide attempts are based on hospital admissions, but do not include admissions to federal hospitals. ZCTAs are generalized area representations of ZIP Code service routes developed by the Census Bureau for tabulating summary data from Census 2000.

**SOURCES:** DSHS Research and Data Analysis, Community Outcome and Risk Evaluation Geographic Information System (CORE-GIS). County, School District, and ZCTA boundaries from US Census Bureau 2009 TIGER files.

January 26, 2011

#### Victims of Child Abuse and Neglect in Accepted Referrals

by Zip Code Tabulation Area (ZCTA), Columbia County, 2009



**DATA NOTES:** The annual number of children (age birth-17) identified as victims in reports to Child Protective Services that were accepted for further action, per 1,000 children (age birth-17). Children are counted more than once if they are reported as a victim more than once during the year. A 'referral' is a report of suspected child abuse. ZCTAs are generalized area representations of ZIP Code service routes developed by the Census Bureau for tabulating summary data from Census 2000.

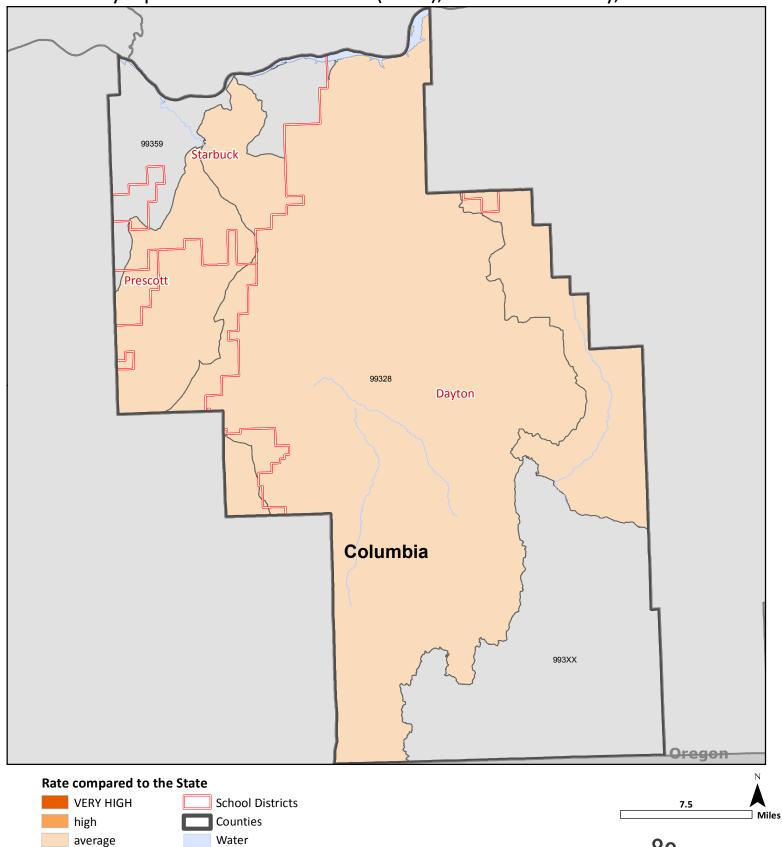
**SOURCES:** DSHS Research and Data Analysis, Community Outcome and Risk Evaluation Geographic Information System (CORE-GIS). County, School District, and ZCTA boundaries from US Census Bureau 2009 TIGER files.



**RDA** Research & Data Analysis Division

#### Temporary Assistance to Needy Families (TANF), Child Recipients

by Zip Code Tabulation Area (ZCTA), Columbia County, 2009



low or very low

Water Not applicable

**DATA NOTES:** The yearly number of children (age birth-17) participating in Aid to Families (AFDC/TANF) programs in the fiscal year, per 1,000 children (age birth-17). ZCTAs are generalized area representations of ZIP Code service routes developed by the Census Bureau for tabulating summary data from Census 2000.

**SOURCES:** DSHS Research and Data Analysis, Community Outcome and Risk Evaluation Geographic Information System (CORE-GIS). County, School District, and ZCTA boundaries from US Census Bureau 2009 TIGER files.

Washington State Department of Social & Health Services

January 26, 2011

# Food Stamp Recipients (All Ages) by Zip Code Tabulation Area (ZCTA), Columbia County, 2009 993HH 99359 arbuck Prescott 99328 Dayton Columbia 993XX Oregon Rate compared to the State VERY HIGH School Districts Miles high Counties

average low or very low Counties Water Not applicable

**DATA NOTES:** The number of persons (all ages) receiving food stamps in the fiscal year, per 1,000 persons (all ages). ZCTAs are generalized area representations of ZIP Code service routes developed by the Census Bureau for tabulating summary data from Census 2000.

**RDA** Research & Data Analysis Division

**SOURCES:** DSHS Research and Data Analysis, Community Outcome and Risk Evaluation Geographic Information System (CORE-GIS). County, School District, and ZCTA boundaries from US Census Bureau 2009 TIGER files.

January 26, 2011

ashington State

Department of Social