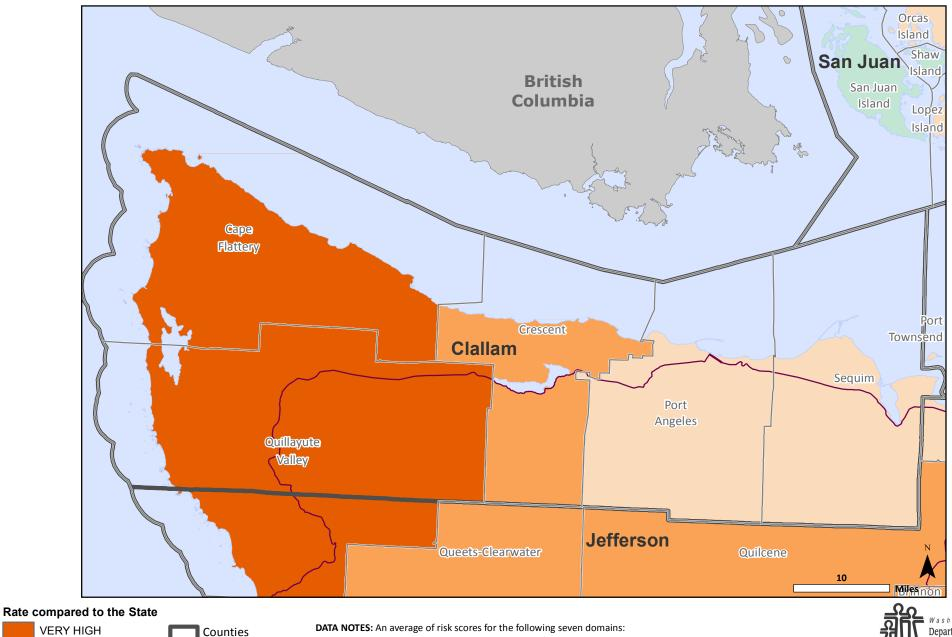
Composite Risk Score

by School District, Clallam County, 2009



Early Academic Failure, Criminal Acts, Poor Mental Health, Poverty, Prevalence of Drug or Alcohol Use,

Academic Failure, and Troubled Families. The domain risk scores were calculated using standardized indicators in each domain.



RDA Research & Data Analysis Division

SOURCES: DSHS Research and Data Analysis, Community Outcome and Risk Evaluation Geographic Information System (CORE-GIS)

high

average

low or very low

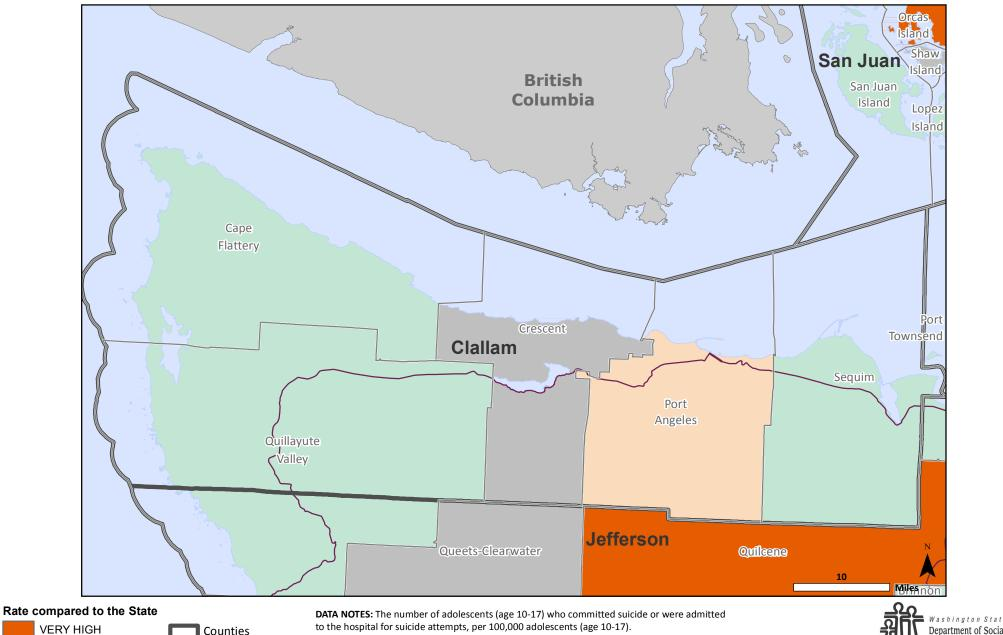
Highways


Not applicable

Water

Suicide and Suicide Attempts (Age 10-17)

by School District, Clallam County, 2009





to the hospital for suicide attempts, per 100,000 adolescents (age 10-17).

Suicides are based on death certificate information. Suicide attempts are based on hospital admissions, but do not include admissions to federal hospitals.

SOURCES: Washington State Department of Health,

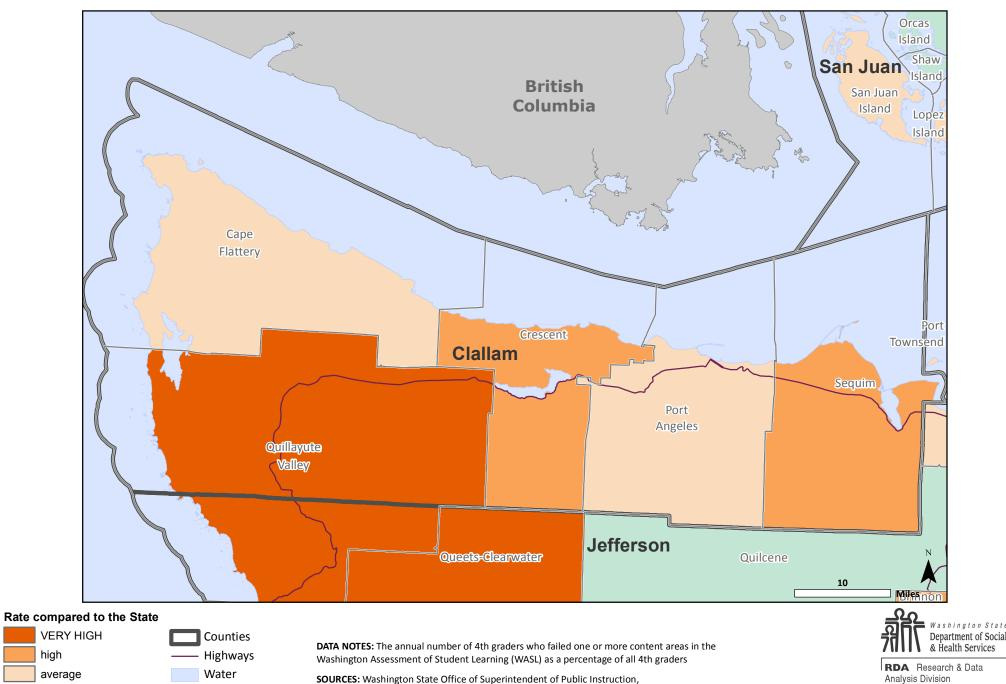
Comprehensive Hospital Abstract Reporting System (CHARS), Death Certificate Data, Population Estimates

RDA Research & Data Analysis Division January 21, 2011

& Health Services

Poor Academic Performance, Grade 4

by School District, Clallam County, 2009



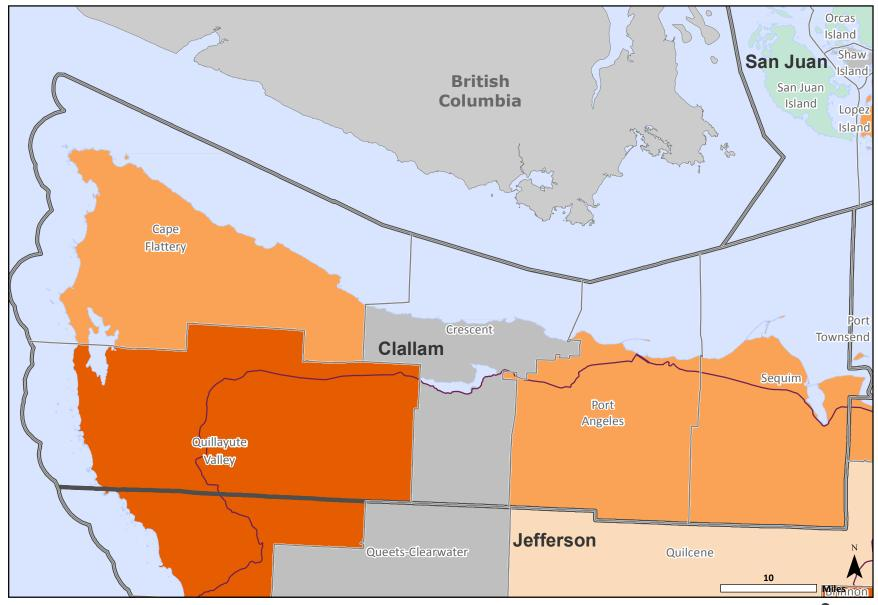
Instructional Programs, Curriculum and Assessment.

low or very low

Not applicable

Victims of Child Abuse and Neglect in Accepted Referrals

by School District, Clallam County, 2009



Rate compared to the State



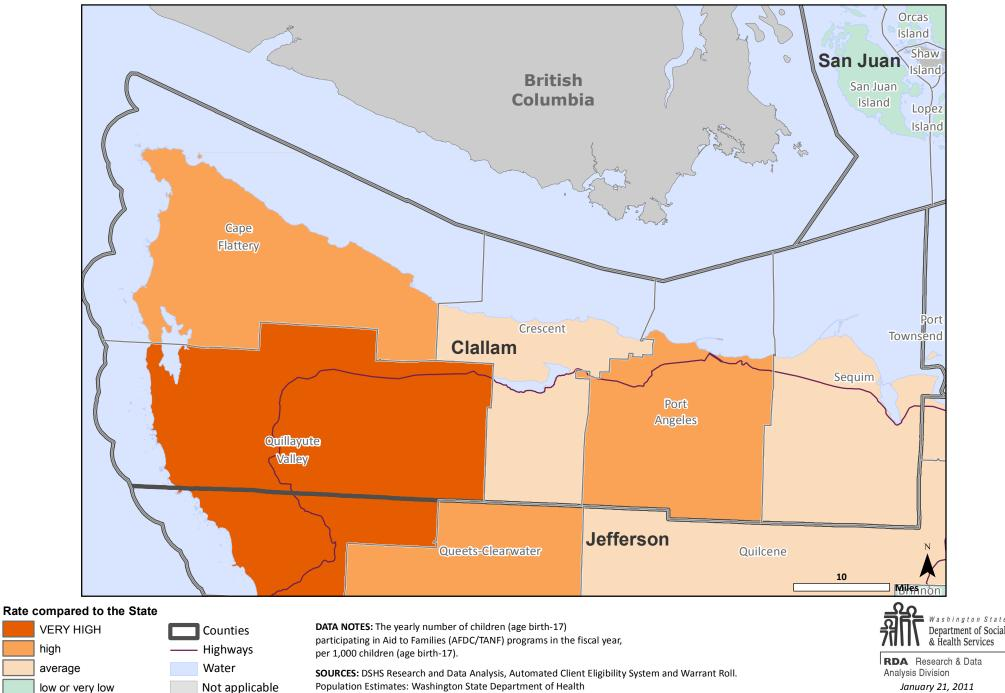
DATA NOTES: The annual number of children (age birth-17) identified as victims in reports to Child Protective Services that were accepted for further action, per 1,000 children (age birth-17). Children are counted more than once if they are reported as a victim more than once during the year. A 'referral' is a report of suspected child abuse.

SOURCES: DSHS Children's Administration, Administrative Services, FamLink Data Warehouse. Population Estimates: Washington State Department of Health Department of Social & Health Services

ashington State

Temporary Assistance to Needy Families (TANF), Child Recipients

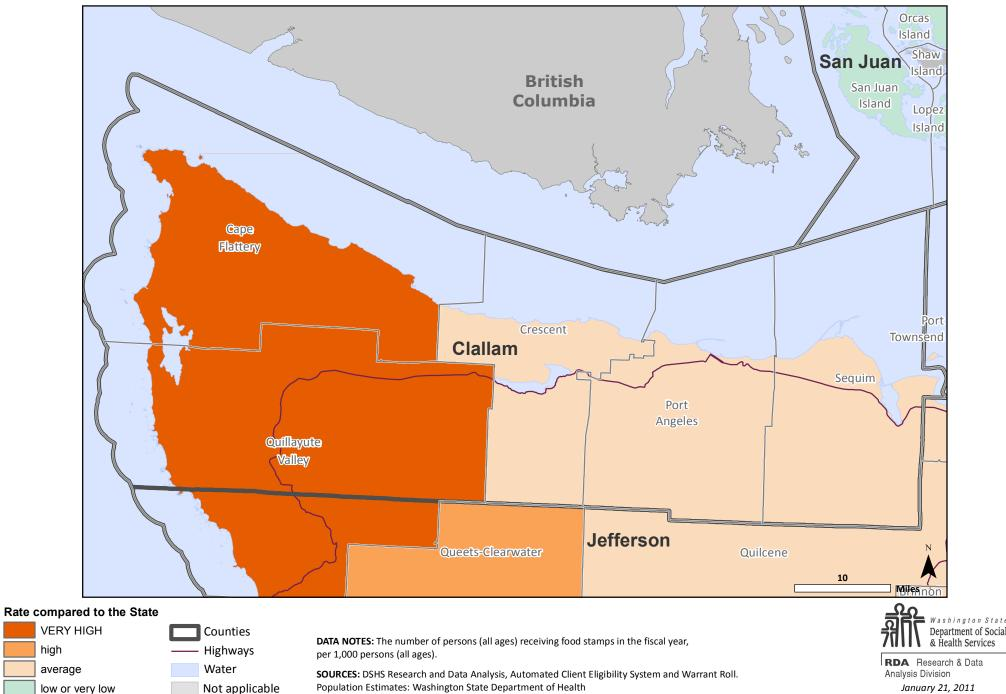
by School District, Clallam County, 2009



high

Food Stamp Recipients (All Ages)

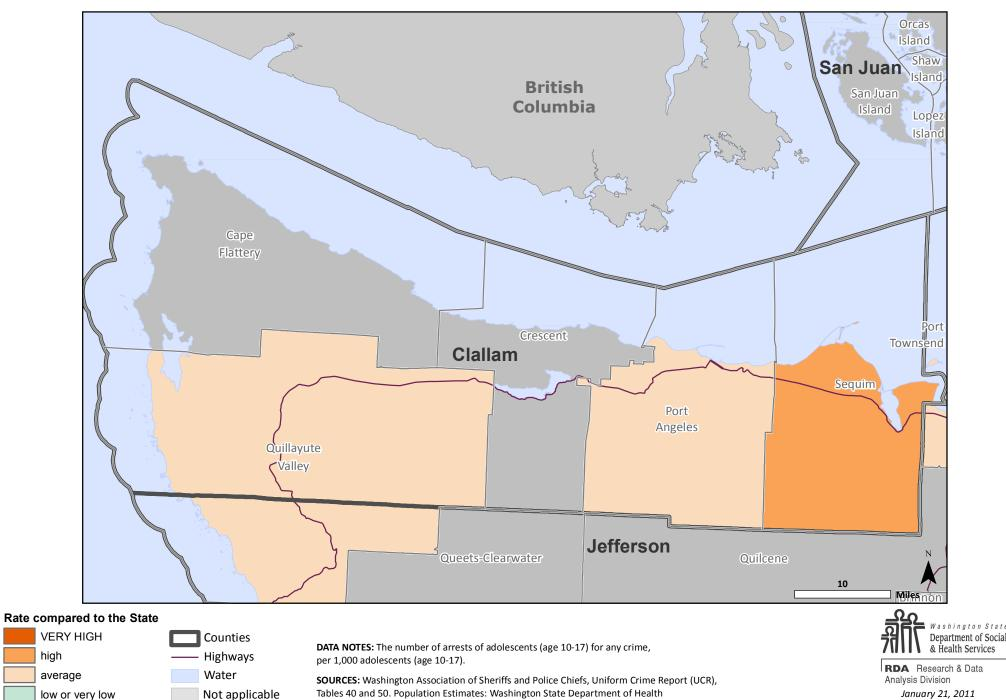
by School District, Clallam County, 2009



high

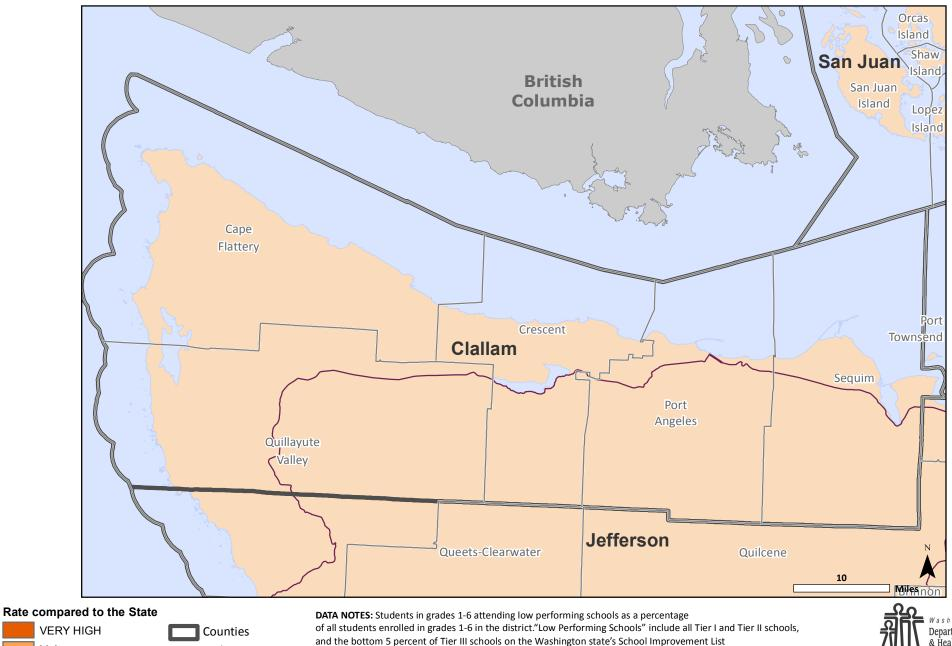
Total Arrests (Age 10-17)

by School District, Clallam County, 2009



Students in Low Performing Schools, Grades 1-6

by School District, Clallam County, 2009



Department of Social & Health Services

SOURCES: Washington State Office of Superintendent of Public Instruction.

(http://www.k12.wa.us/Improvement/FederalGrants/SchoolImprovementListTierI-II-%20IIISchools.pdf).

high

average

low or very low

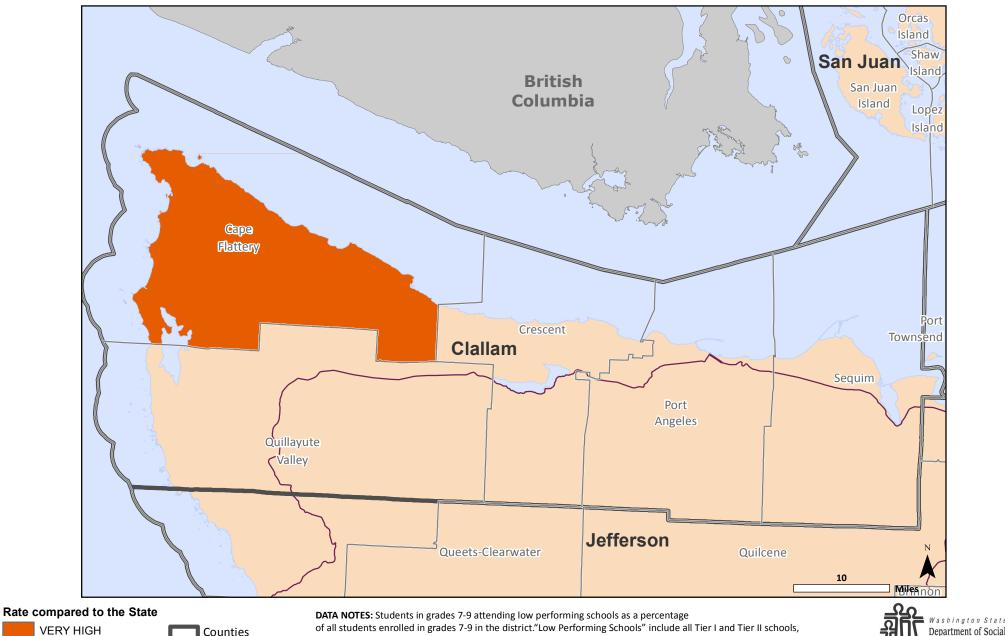
Highways

Not applicable

Water

Students in Low Performing Schools, Grades 7-9

by School District, Clallam County, 2009





of all students enrolled in grades 7-9 in the district."Low Performing Schools" include all Tier I and Tier II schools, and the bottom 5 percent of Tier III schools on the Washington state's School Improvement List (http://www.k12.wa.us/Improvement/FederalGrants/SchoolImprovementListTierI-II-%20IIISchools.pdf).

RDA Research & Data Analysis Division January 21, 2011

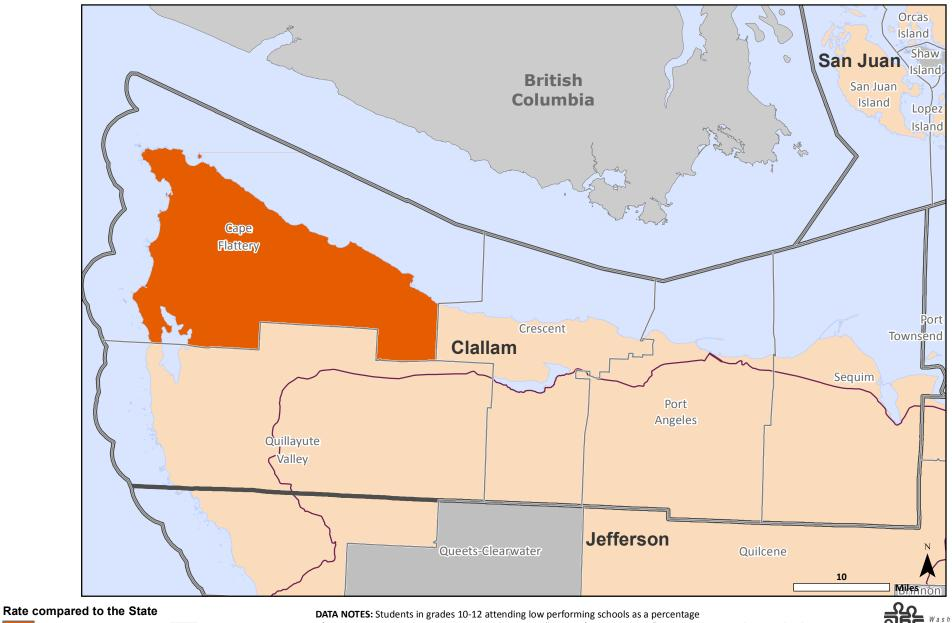
SOURCES: Washington State Office of Superintendent of Public Instruction.


naton State

& Health Services

Students in Low Performing Schools, Grades 10-12

by School District, Clallam County, 2009





of all students enrolled in grades 10-12 in the district."Low Performing Schools" include all Tier I and Tier II schools, and the bottom 5 percent of Tier III schools on the Washington state's School Improvement List (http://www.k12.wa.us/Improvement/FederalGrants/SchoolImprovementListTierI-II-%20IIISchools.pdf).

RDA Research & Data Analysis Division January 21, 2011

naton State

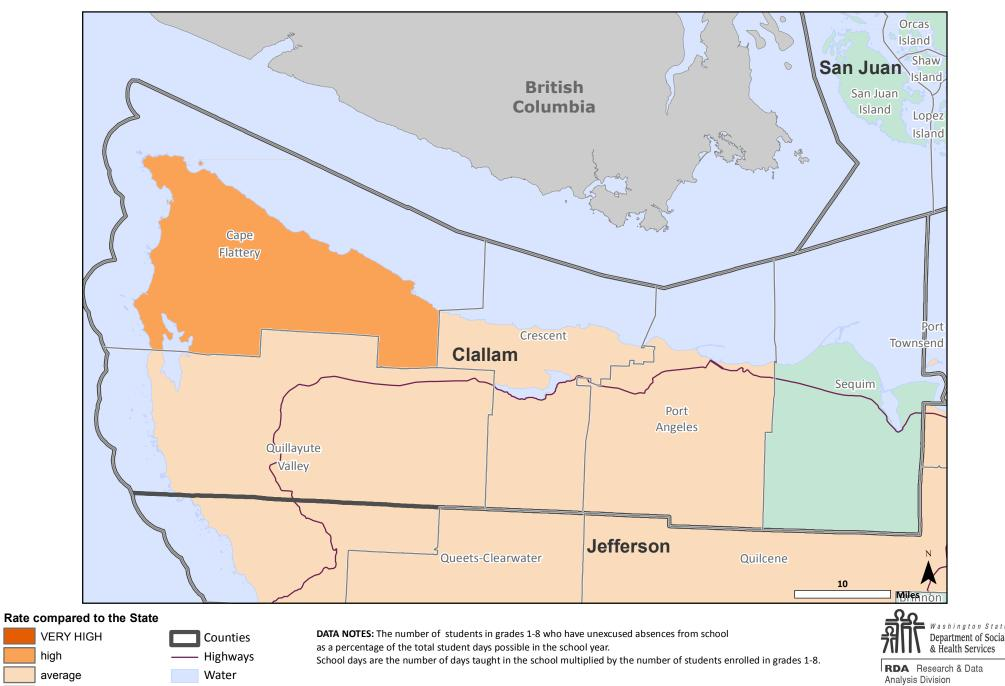
Department of Social

& Health Services

SOURCES: Washington State Office of Superintendent of Public Instruction.

Absenteeism, Grades 1-8

by School District, Clallam County, 2009



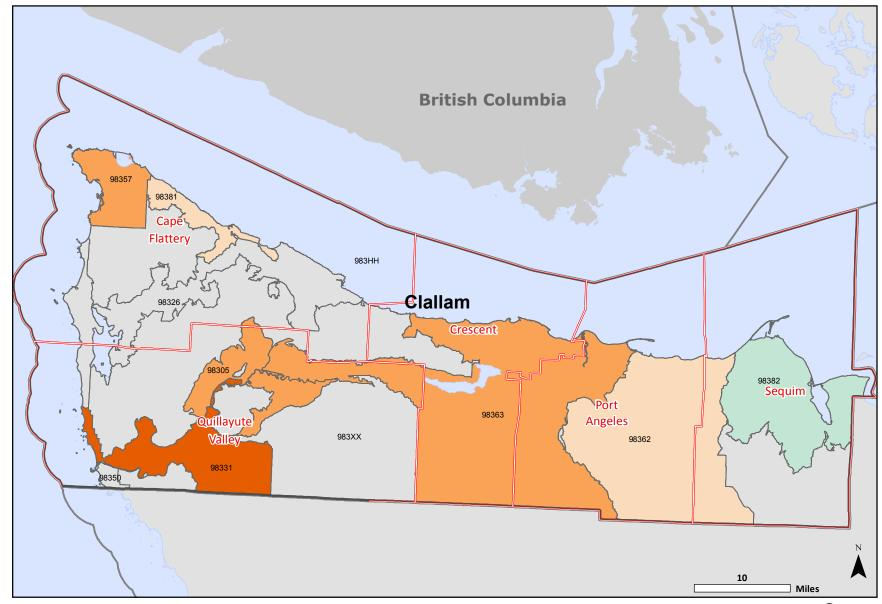
SOURCES: Washington State Office of Superintendent of Public Instruction.

low or very low

Not applicable

Composite Risk Score

by Zip Code Tabulation Area (ZCTA), Clallam County, 2009



Rate compared to the State



DATA NOTES: Composite Risk Score is an average of risk scores for the following three domains: Poor Mental Health, Economic Deprivation, and Troubled Families. The domain risk scores were calculated using standardized indicators in each domain. Composite Risk Score for each ZCTA is mapped based on the standard deviations from the mean score. ZCTAs are generalized area representations of ZIP Code service routes developed by the Census Bureau for tabulating summary data from Census 2000.

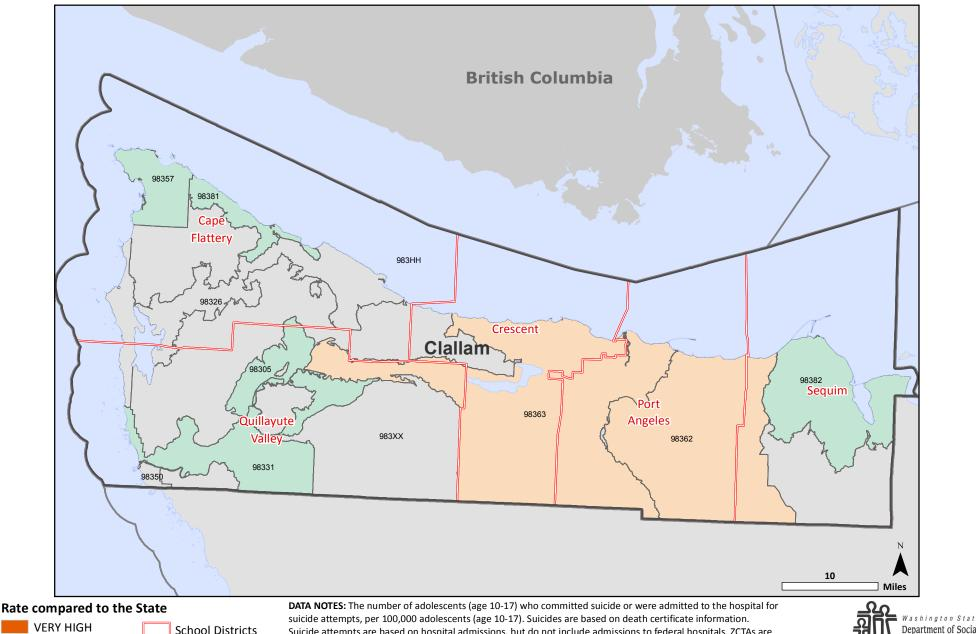
SOURCES: DSHS Research and Data Analysis, Community Outcome and Risk Evaluation Geographic Information System (CORE-GIS). County, School District, and ZCTA boundaries from US Census Bureau 2009 TIGER files.

Washington State Department of Social & Health Services

RDA Research & Data Analysis Division January 31, 2011

Suicide and Suicide Attempts (Age 10-17)

by Zip Code Tabulation Area (ZCTA), Clallam County, 2009





suicide attempts, per 100,000 adolescents (age 10-17). Suicides are based on death certificate information. Suicide attempts are based on hospital admissions, but do not include admissions to federal hospitals. ZCTAs are generalized area representations of ZIP Code service routes developed by the Census Bureau for tabulating summary data from Census 2000.

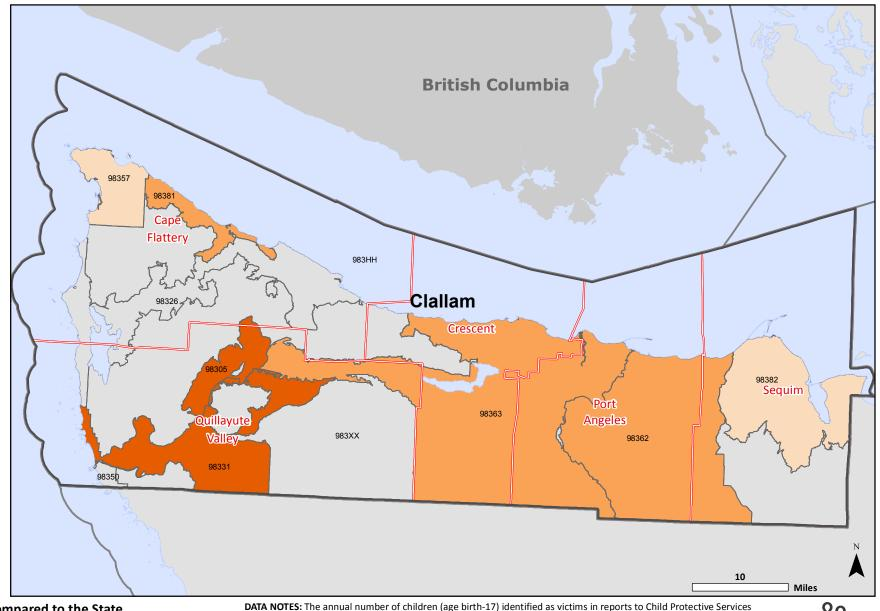
SOURCES: DSHS Research and Data Analysis, Community Outcome and Risk Evaluation Geographic Information System (CORE-GIS). County, School District, and ZCTA boundaries from US Census Bureau 2009 TIGER files.

RDA Research & Data Analysis Division January 31, 2011

& Health Service

Victims of Child Abuse and Neglect in Accepted Referrals

by Zip Code Tabulation Area (ZCTA), Clallam County, 2009



Rate compared to the State



that were accepted for further action, per 1,000 children (age birth-17) Identified as victims in reports to Child Protective Services that were accepted for further action, per 1,000 children (age birth-17). Children are counted more than once if they are reported as a victim more than once during the year. A 'referral' is a report of suspected child abuse. ZCTAs are generalized area representations of ZIP Code service routes developed by the Census Bureau for tabulating summary data from Census 2000.

SOURCES: DSHS Research and Data Analysis, Community Outcome and Risk Evaluation Geographic Information System (CORE-GIS). County, School District, and ZCTA boundaries from US Census Bureau 2009 TIGER files.

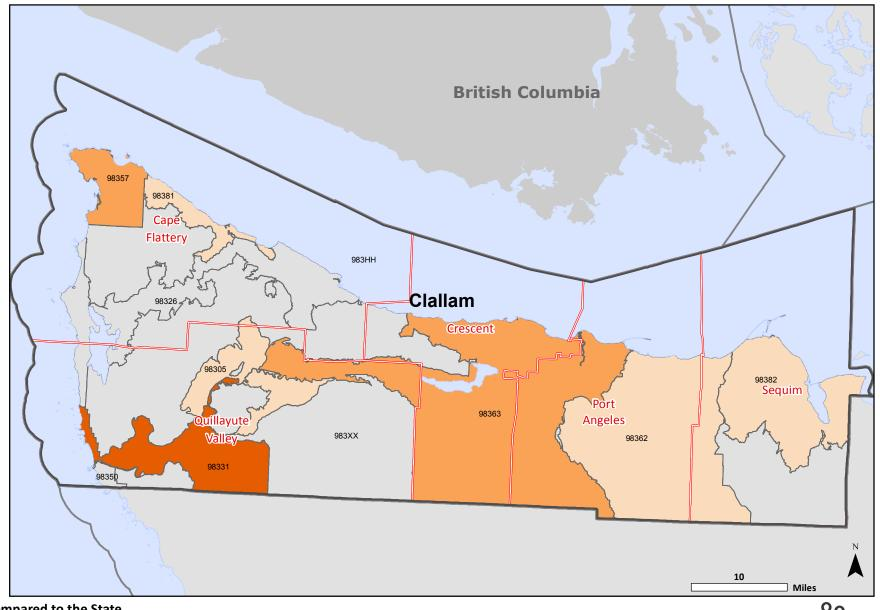
RDA Research & Data Analysis Division

ington State

Department of Socia

Temporary Assistance to Needy Families (TANF), Child Recipients

by Zip Code Tabulation Area (ZCTA), Clallam County, 2009



Rate compared to the State



DATA NOTES: The yearly number of children (age birth-17) participating in Aid to Families (AFDC/TANF) programs in the fiscal year, per 1,000 children (age birth-17). ZCTAs are generalized area representations of ZIP Code service routes developed by the Census Bureau for tabulating summary data from Census 2000.

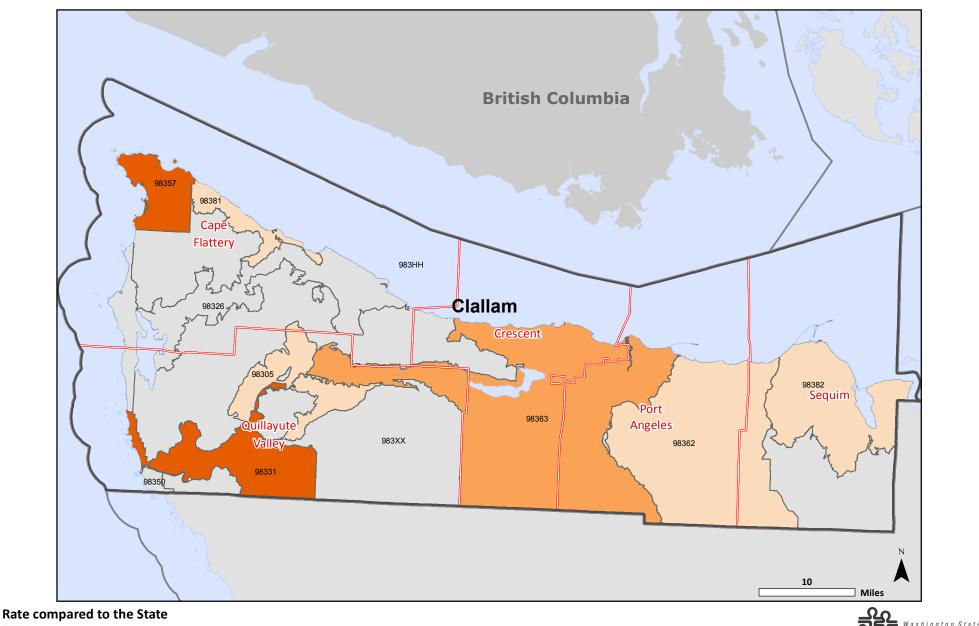
SOURCES: DSHS Research and Data Analysis, Community Outcome and Risk Evaluation Geographic Information System (CORE-GIS). County, School District, and ZCTA boundaries from US Census Bureau 2009 TIGER files.



RDA Research & Data Analysis Division January 31, 2011

Food Stamp Recipients (All Ages)

by Zip Code Tabulation Area (ZCTA), Clallam County, 2009





DATA NOTES: The number of persons (all ages) receiving food stamps in the fiscal year, per 1,000 persons (all ages). ZCTAs are generalized area representations of ZIP Code service routes developed by the Census Bureau for tabulating summary data from Census 2000.

SOURCES: DSHS Research and Data Analysis, Community Outcome and Risk Evaluation Geographic Information System (CORE-GIS). County, School District, and ZCTA boundaries from US Census Bureau 2009 TIGER files.

RDA Research & Data Analysis Division

Department of Social

& Health Services